

This project is located on Letna plain where the remains of the communist statue reside. The site will include the park area up to the main road where the Sparta stadium and Sparta tram stops are located. The project will be to revitalize the area for all seasons with a facility located centrally to encourage more use of the park year-round.

The goal of the project is to blend the two main cultures that are on site, what I call "urban" and "leisure." The facility will be near the art installation of the metronome but will not interfere while allowing access to the site's original title of Belveder or scenic view. This will be done by keeping the number of floors for the building low while setting the facility back to lessen its impact on the city skyline from the perspective of the pedestrian. The site had a bomb shelter created and will also utilize this space to bring a new life to an abandoned area

## **Project Identification**

Page 4

## Analysis

Pages 5 - 13

## Concept

Pages 14 - 23

## **Facility Concept and Drawings**

Pages 25 - 37

## **Sustainability**

Page 38

## Renders

Pages 39 - 40

## M.E.P. Drawings

Pages 41 - 55

## **Technical Report**

Pages 56 - 65

## Appendix

Page 66

**Project Identification** 

Project name:Architectural Design 6 – Sharing: AKA - DragonflyLocation:Letna Park, Praha, Czech Republic – Old Stalin statue siteType of building:Multifunctional sports and leisure complexSite:GPS: 50.09815610, 14.41741170

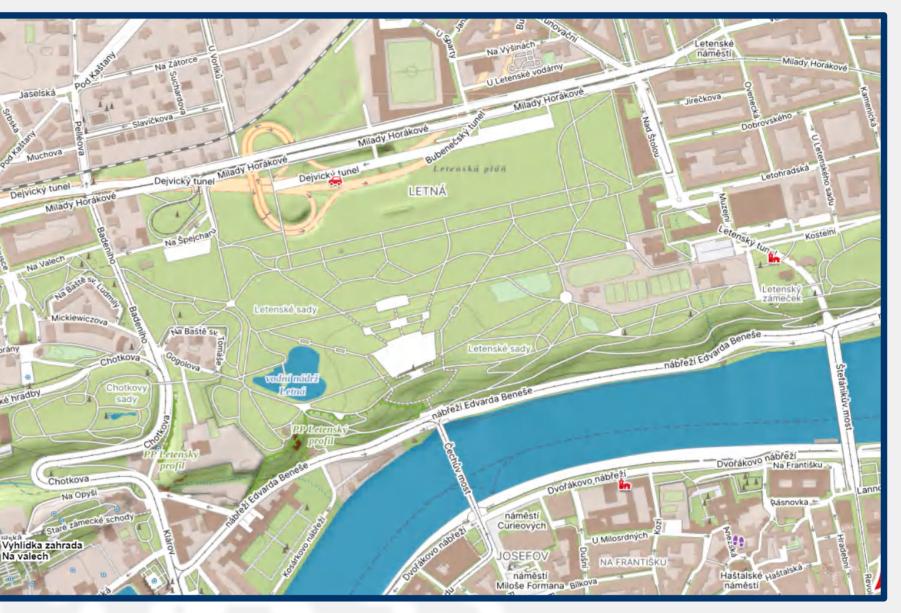
Southern border:Nabrezi Edvarda Benese street (tram stop Cechuv Most)Northern border:Milady Horakove street (tram stop Sparta and Sparta Stadium)Western border:Badeniho street (tram stop Hradcanska ul. Badeniho)Eastern border:The land before the Ministry of Interior building and<br/>Gymnazium Nad Stolou

Developed 0.3 km<sup>2</sup> Built-up volume 200,000 m<sup>3</sup> Parking 15,900 m<sup>2</sup> Already Existing Green Areas 0.3 km<sup>2</sup>



Map of Prague

Letna Site





Highlight of Concept area



Historical map of Prague with the word belvedere - meaning scenic or beautiful view



The Velvet Revolution had a gathering of 750,000 people that happened on the site, this was a non-violent transition of power in 1989 ending more than 40 years of communist rule.



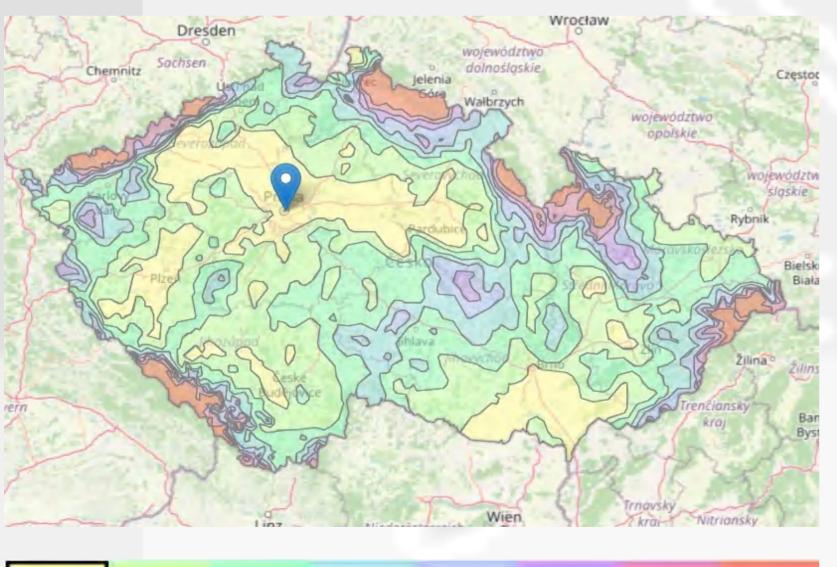
monument of Stalin that measured 15.5 meters high and 22 meters long with a bomb shelter created below it. It took 3 attempts to demolish it to the remnants of what it is today



A demonstration that was the largest protest in the Czech Republic since the fall of communism was the Je to na Nas! (It is up to us!) demonstration and was held on Letna Plain and had 250,000 people in attendance demanding the resignation of the Czech prime minister Andrej Babiš and his justice secretary Marie Benešová. The site has also held several large concerts. Rain

	January	February	March	April	May	June	July	August	September	October	November	Decembe
Avg. Temperature °C	-0.3 °C	0.7 °C	4.4 °C	9.6 °C	14.2 °C	17.8 °C	19.8 °C	19.6 °C (67.3)	15 °C	9.9 °C	5 °C	1.2 °C
(°F) Min. Temperature °C	(31.5) -3 °C	(33.2) -2.7 °C	(39.9) 0.1 °C	(49.3) 4.2 °C	(57.6) 8.9 °C	(64.1) 12.7 °C	(67.6) 14.7 °C	(67.3) 14.6 °C	(59) 10.6 °C	(49.9) 6.3 °C	(41) 2.1 °C	(34.1) -1.3 °C
(°F)	(26.5)	(27.1)	(32.2)	(39.5)	(48.1)	(54.8)	(58.5)	(58.2)	(51.1)	(43.3)	(35.8)	(29.7)
Max. Temperature °C (°F)	2.5 °C (36.4)	4.3 °C (39.8)	8.9 °C (48)	14.6 °C (58.4)	18.9 °C (66.1)	22.3 °C (72.1)	24.4 °C (75.9)	24.4 °C (75.9)	19.5 °C (67.2)	13.9 °C (57.1)	8 °C (46.4)	3.8 °C (38.8)
recipitation / Rainfall	43	37	49	45	71	82	85	75	60	46	47	47
mm (in)	(1.7)	(1.5)	(1.9)	(1.8)	(2.8)	(3.2)	(3.3)	(3)	(2.4)	(1.8)	(1.9)	(1.9)
Humidity	80%	78%	73%	66%	67%	65%	64%	63%	70%	78%	83%	81%
Rainy days	11	9	12	10	12	12	13	11	10	9	10	11
	Elusive um	- 14	29-94 C	-		1.4						
		1		N			_					
		1					2					

Snow



T II III IV V VI VII VIII

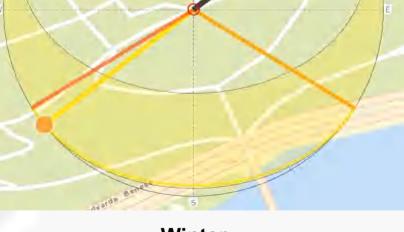
Sunset

Sunrise









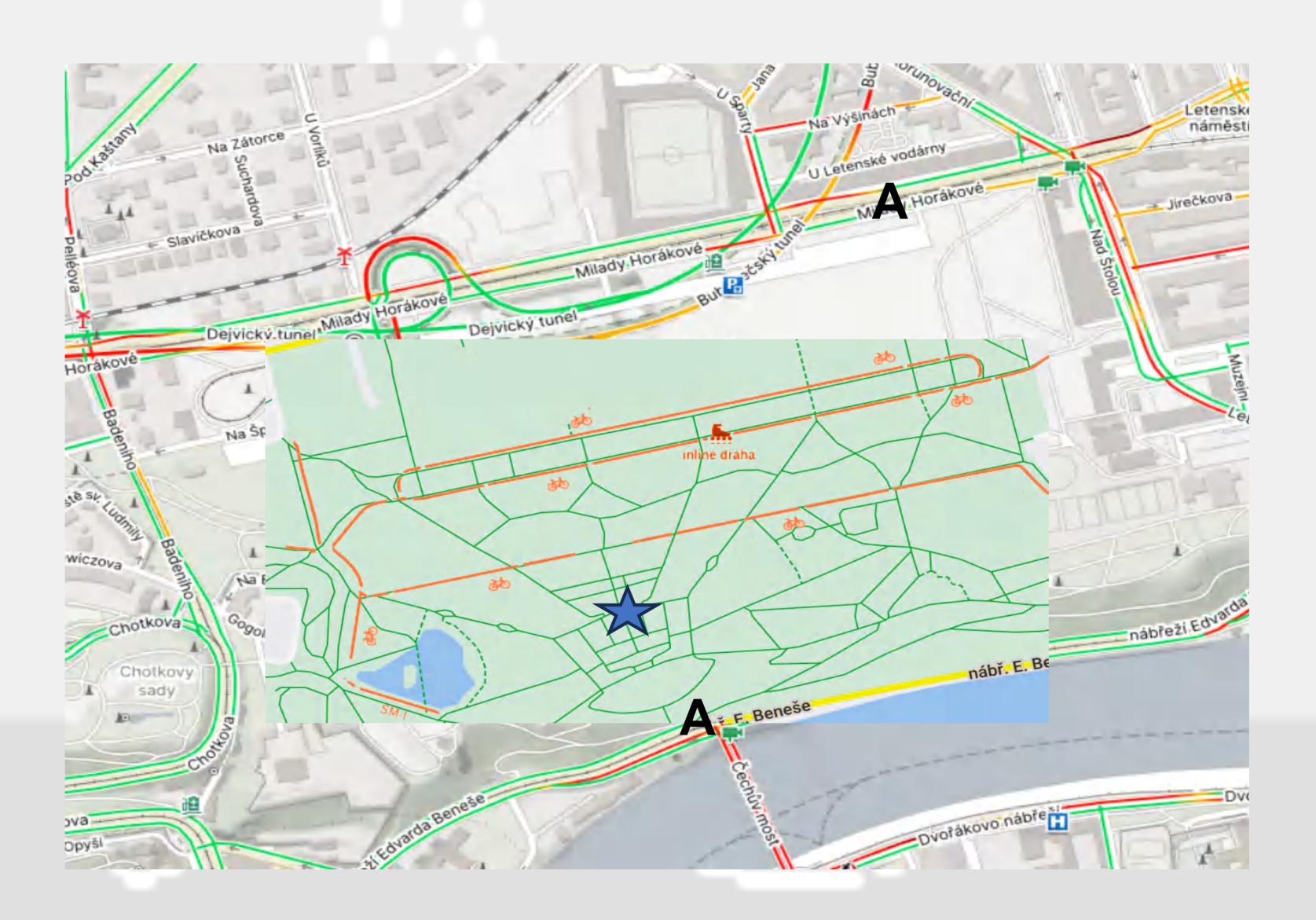
Winter

Transit access surrounding site is good

No ease of access from south side

A = 9 mins B = 14 mins

Star = Metronome

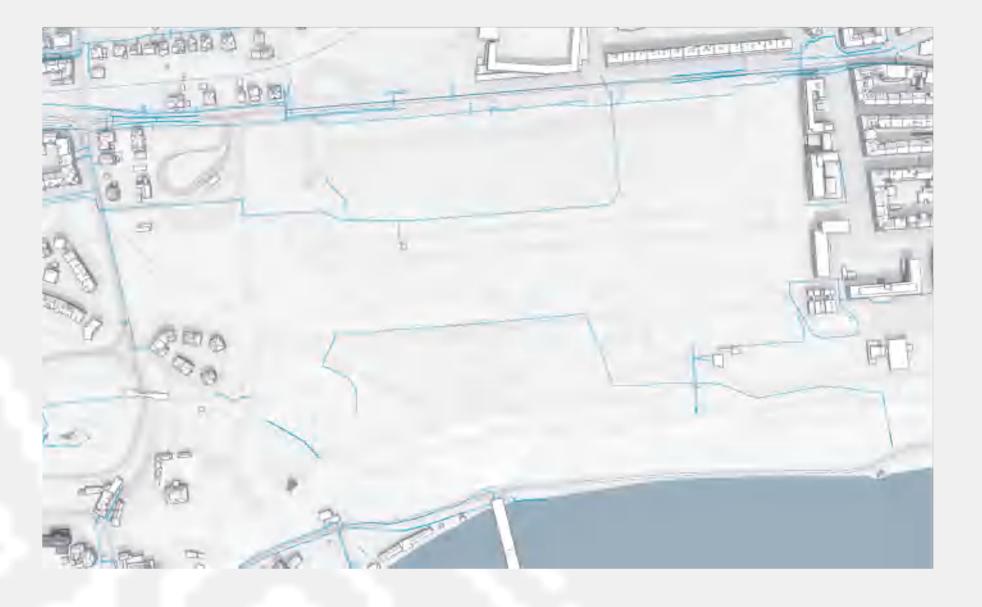


#### Electricity





#### Water



## Sewage




# Site Utilities



Public
Leisure
Blend
Building

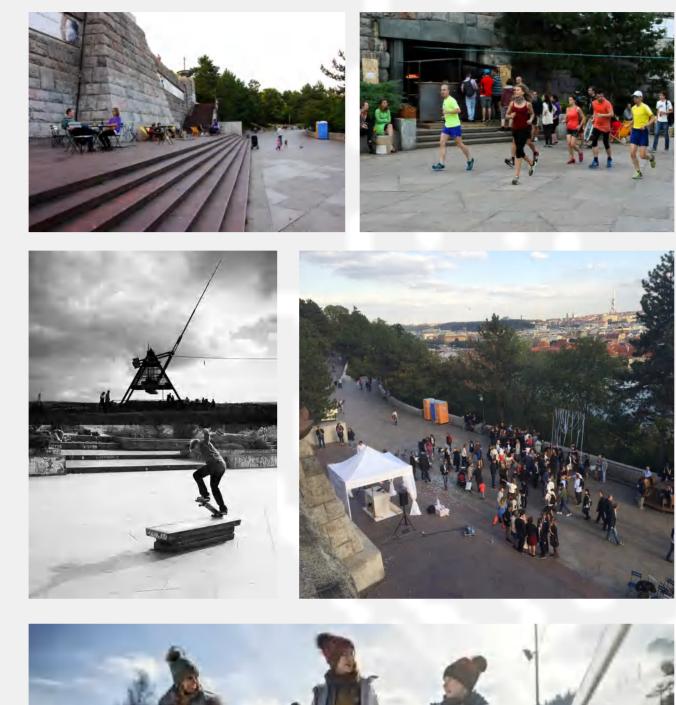


The idea would be to create a blending of these zones with the metronome area to remain as the central gathering area



The site is well used during the warmer months as however during the colder months, close to twothirds of the year, the site is dead and empty.

The concept is to keep as many of the activities on site yearround.

















## Impressions

- Forgotten place and relatively empty
- Difficult climb of stairs or double the time to take steep path
- Great view all though very obstructed
- Could be beautiful in season but very empty and dead during winter
- Public areas are used by few locals and main area of use is near metronome

## **Potentials**

- Site has a lot of area that could be used for leisure activities
- Development of area for a sharing of locals and tourists/leisure
- Lessen the separation of the "cultures" similar to how the metronome area is but stretch it out to other parts of the park
- Redevelop so that the dirt area can be utilized as a square with multiple functions
- Multiyear gardens so that the area does not look so bare



### The Site was divided into four sections

For each a concept was created that would allow a sharing of spaces for both urban and leisure groups





For the hill area a walking bridge to the site from the tram station was thought of and the use of a spiral walkway theat carved into the hill allowed a lower profile. The facility was also set back on the site to not change the city skyline from the pedestrians point of view












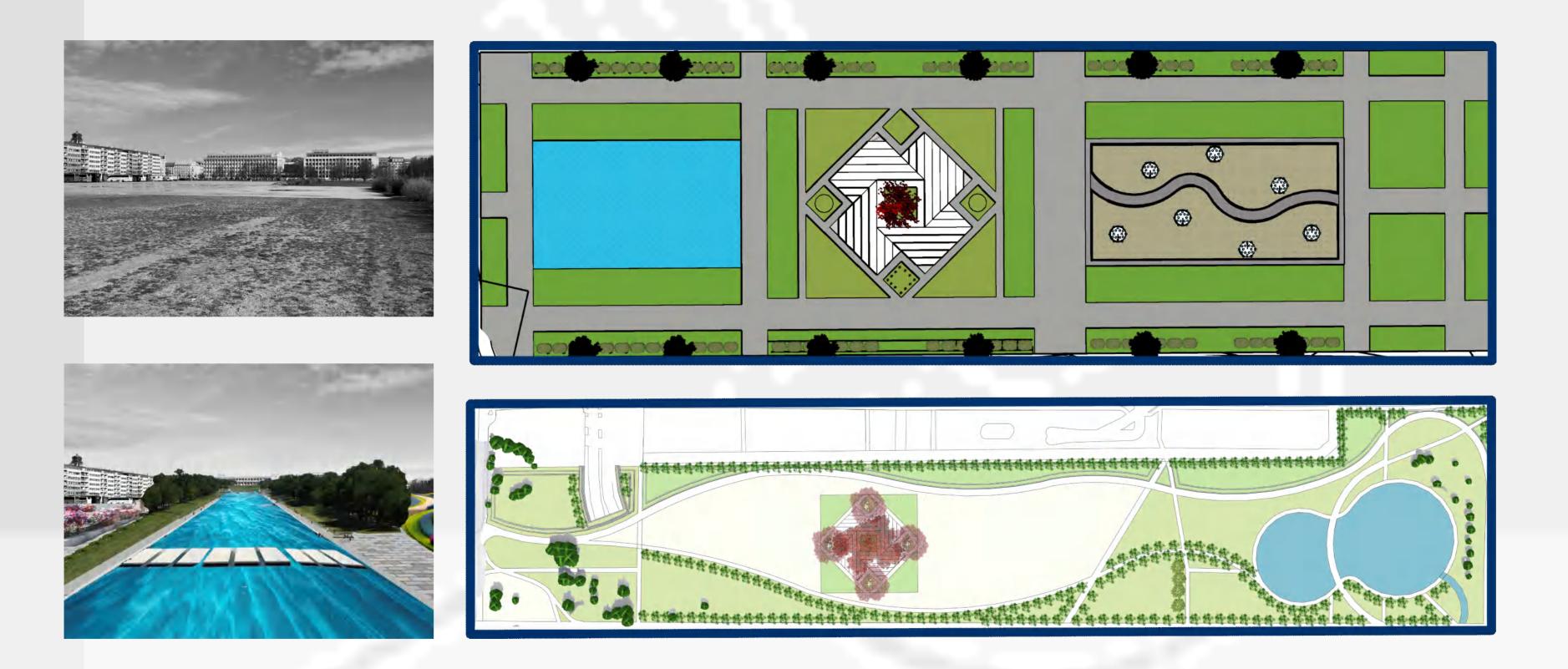





The bridge would also have a hanging garden under the walking paths



The Public square went through a number of changes. Due to the history of the area and proximity to residences a large square was thought appropriate. The square would get a large seating areas as well as a pond that could be drained and frozen in the winter to ice-skate since a temporary structure is put up and taken down every season.









The final design of the site with all four seasons





The park area was always thought of as a nice place to be able to wander, so curving paths with alcoves were in mind.










Final design of the park with the four seasons





The rollerblading path within the park area will be turned into a promenade with more lighting in mind. The center area will also be for water collection and storage of the site for sustainability purposes.

Llumion



**Concept - Park** 

The Facility entrance would have a nice resting area that will allow any rain to runn down to a small pool that would then connect to the lake already on site.



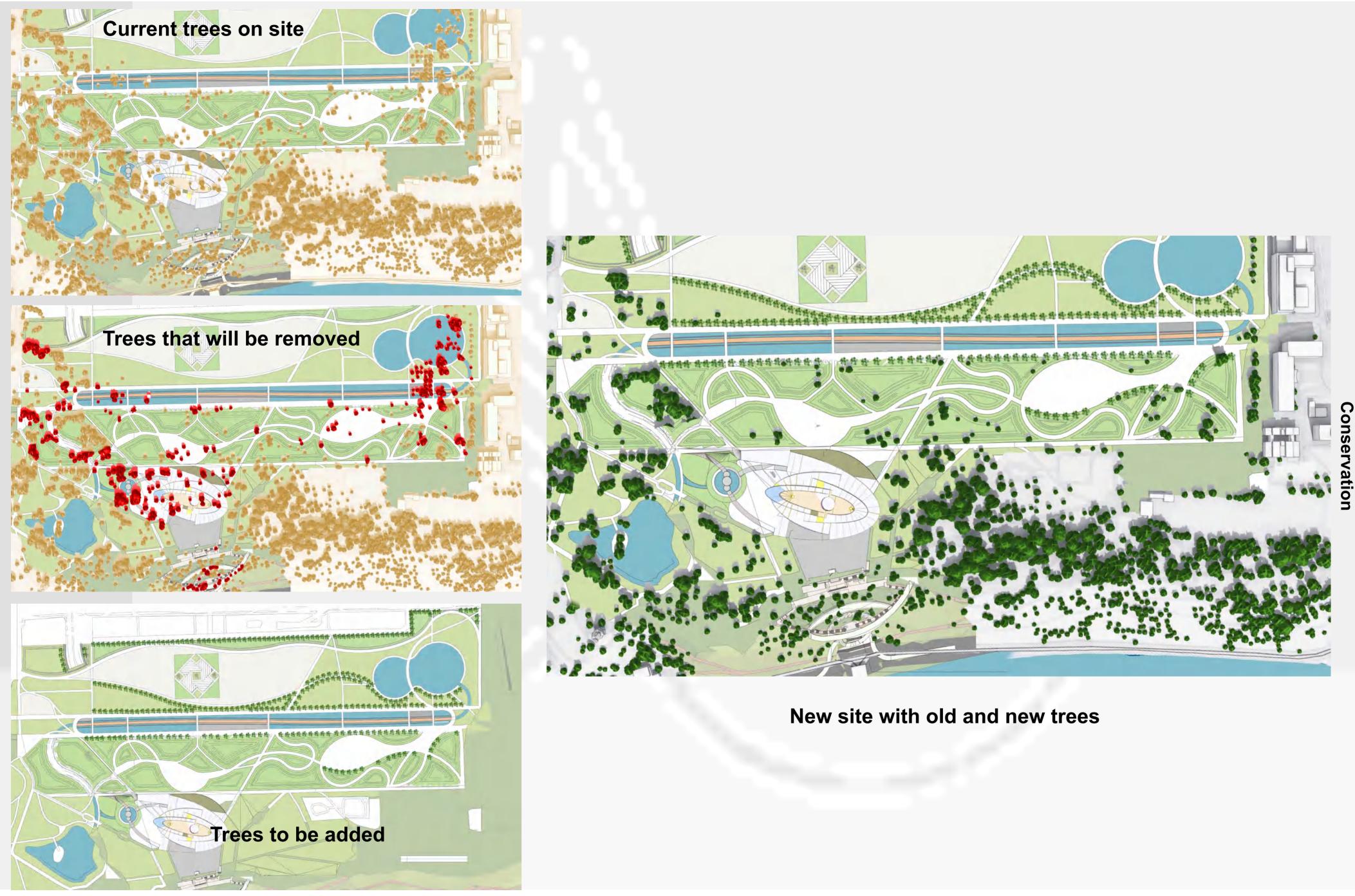






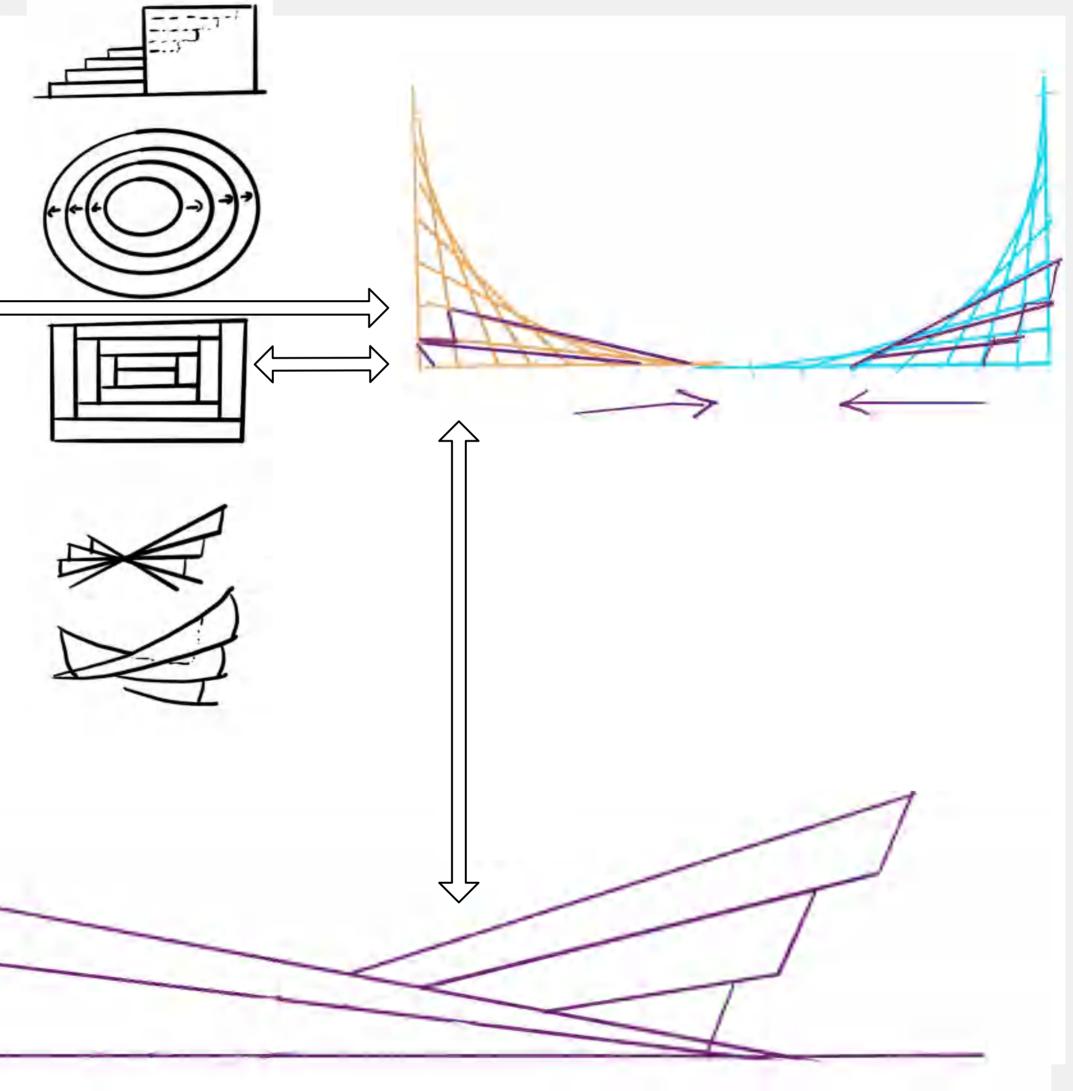


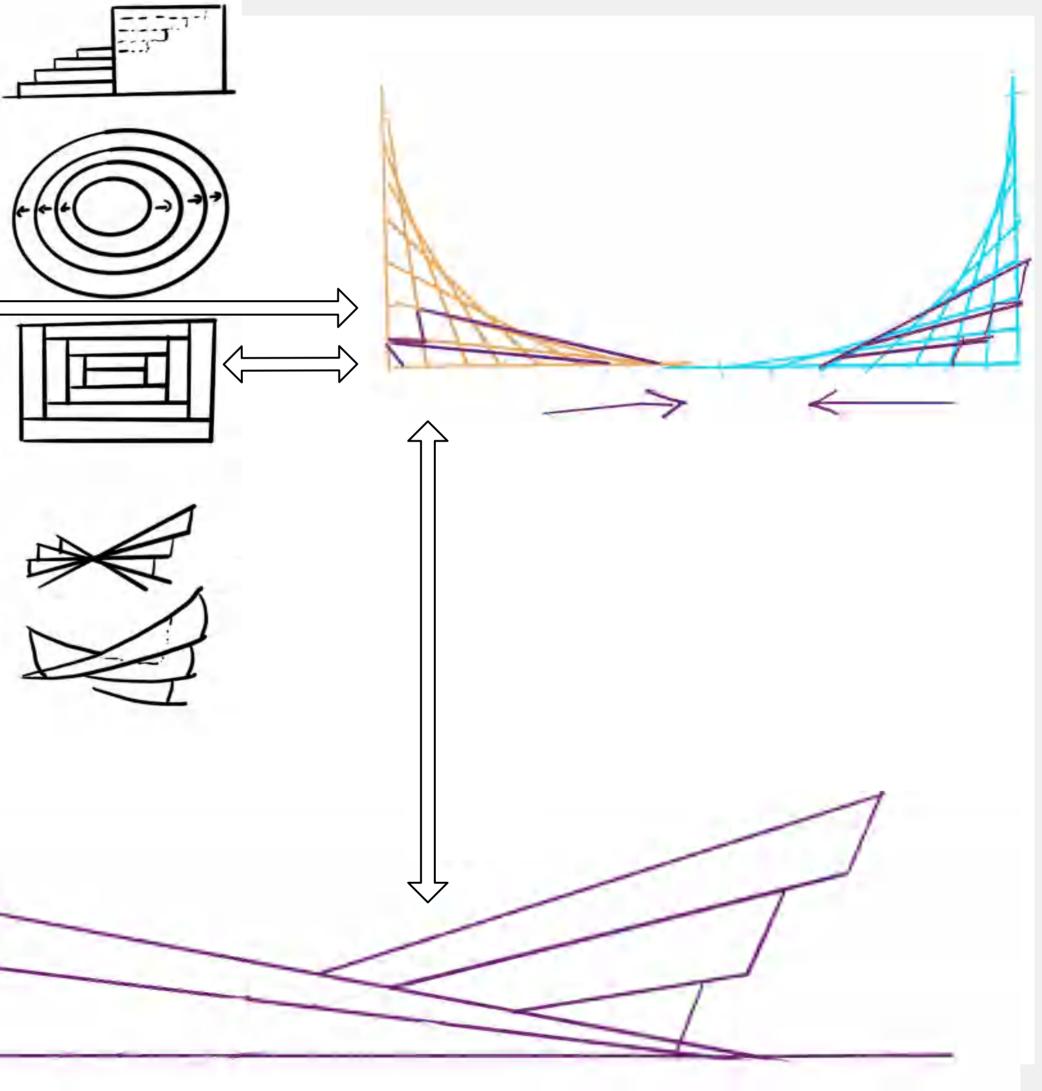


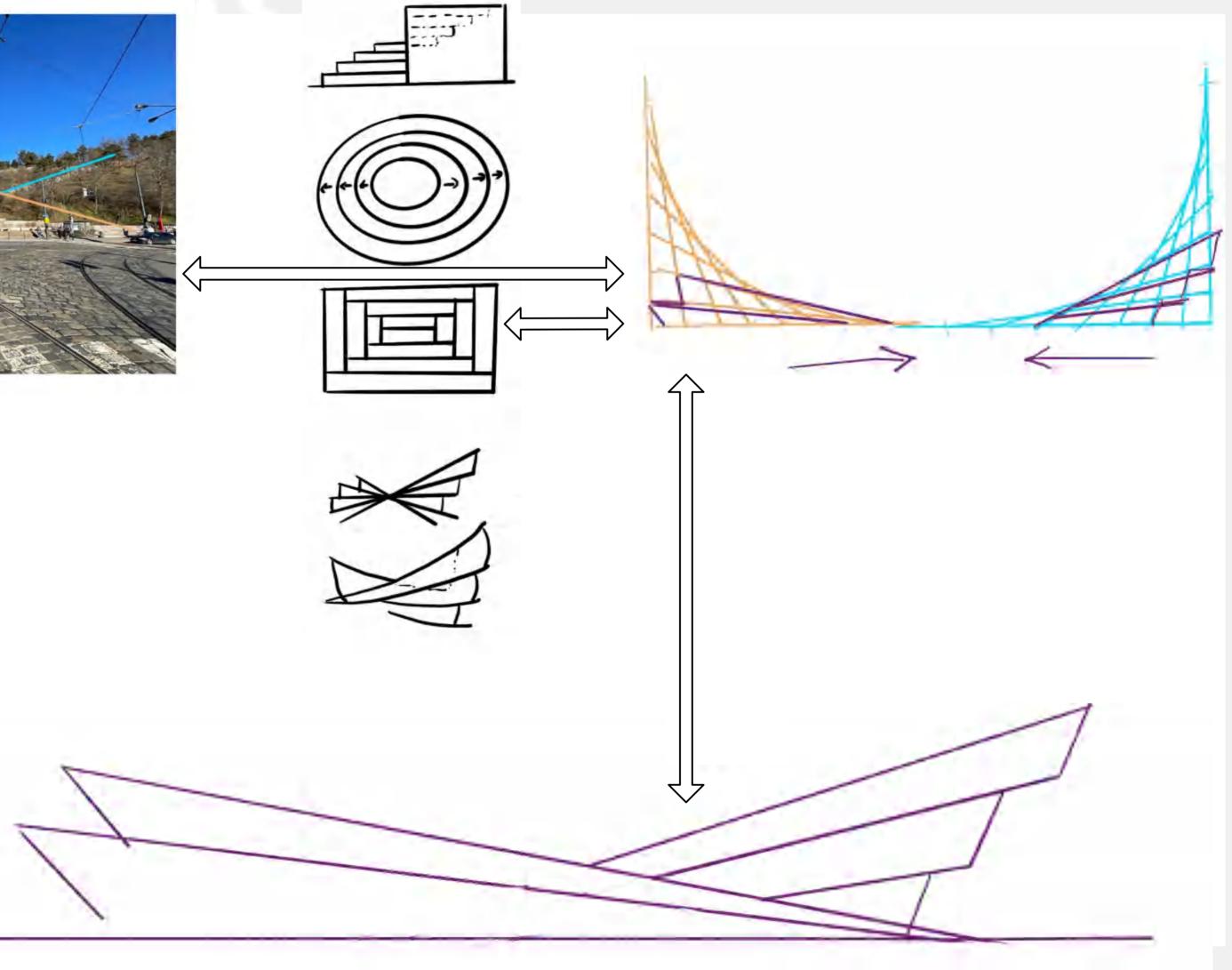


The facilities shape was a number of different ideas from a step design that then meshed with the "V' shape created by the stairs in the hill. With this the lines were used to create curved geometry and the grid in between the lines was used as inspiration for the shape.







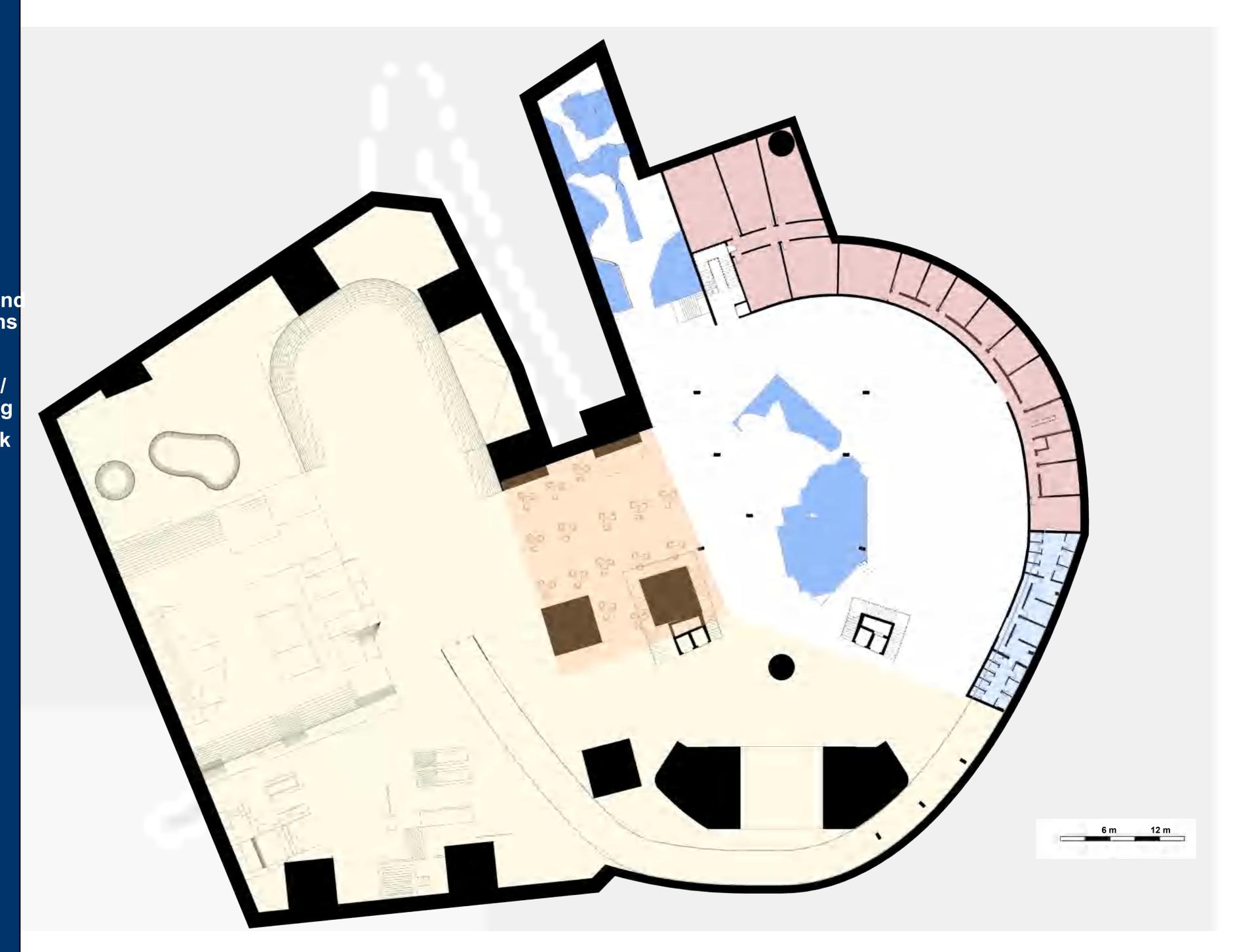




**Concept - Facility** 

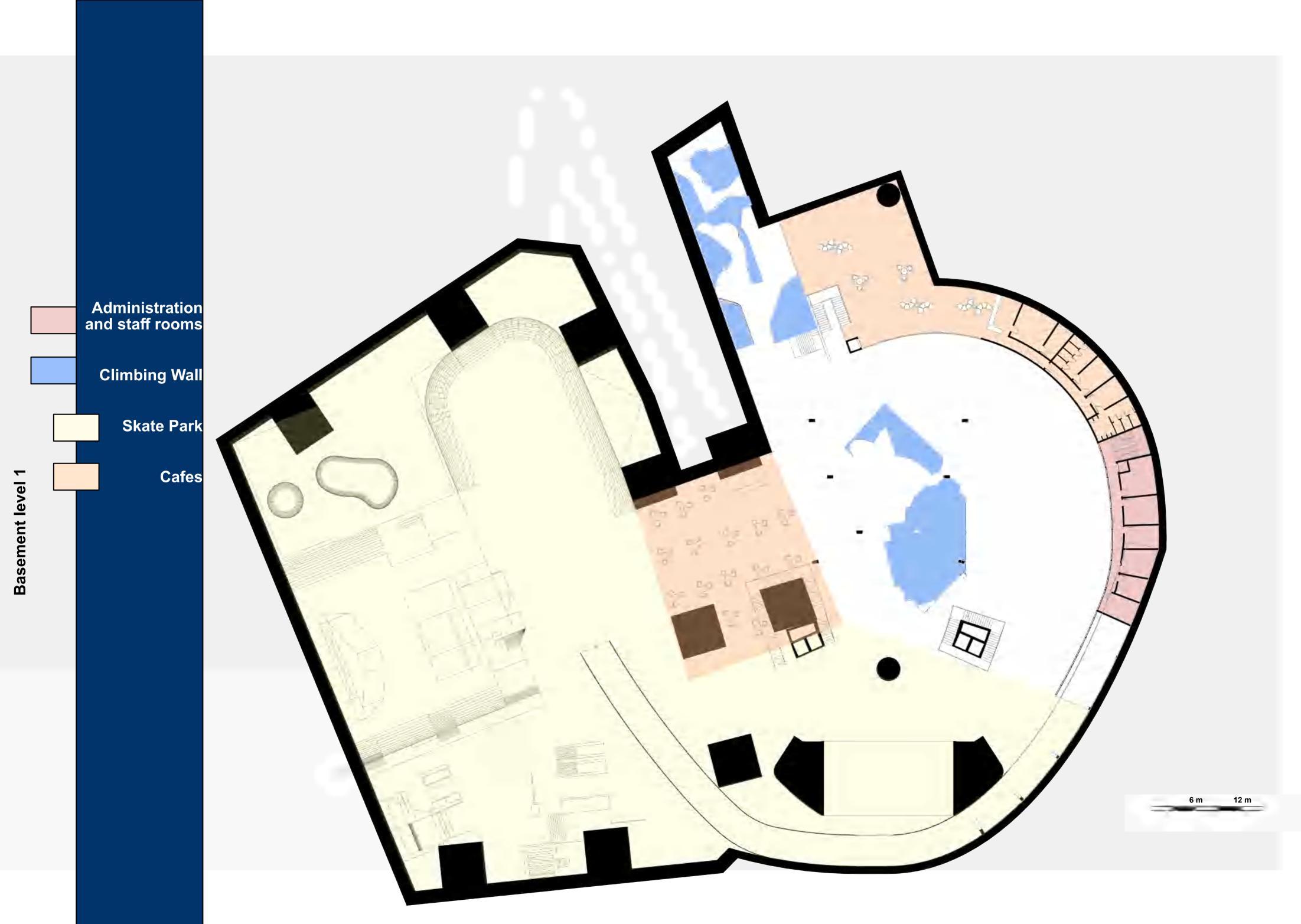






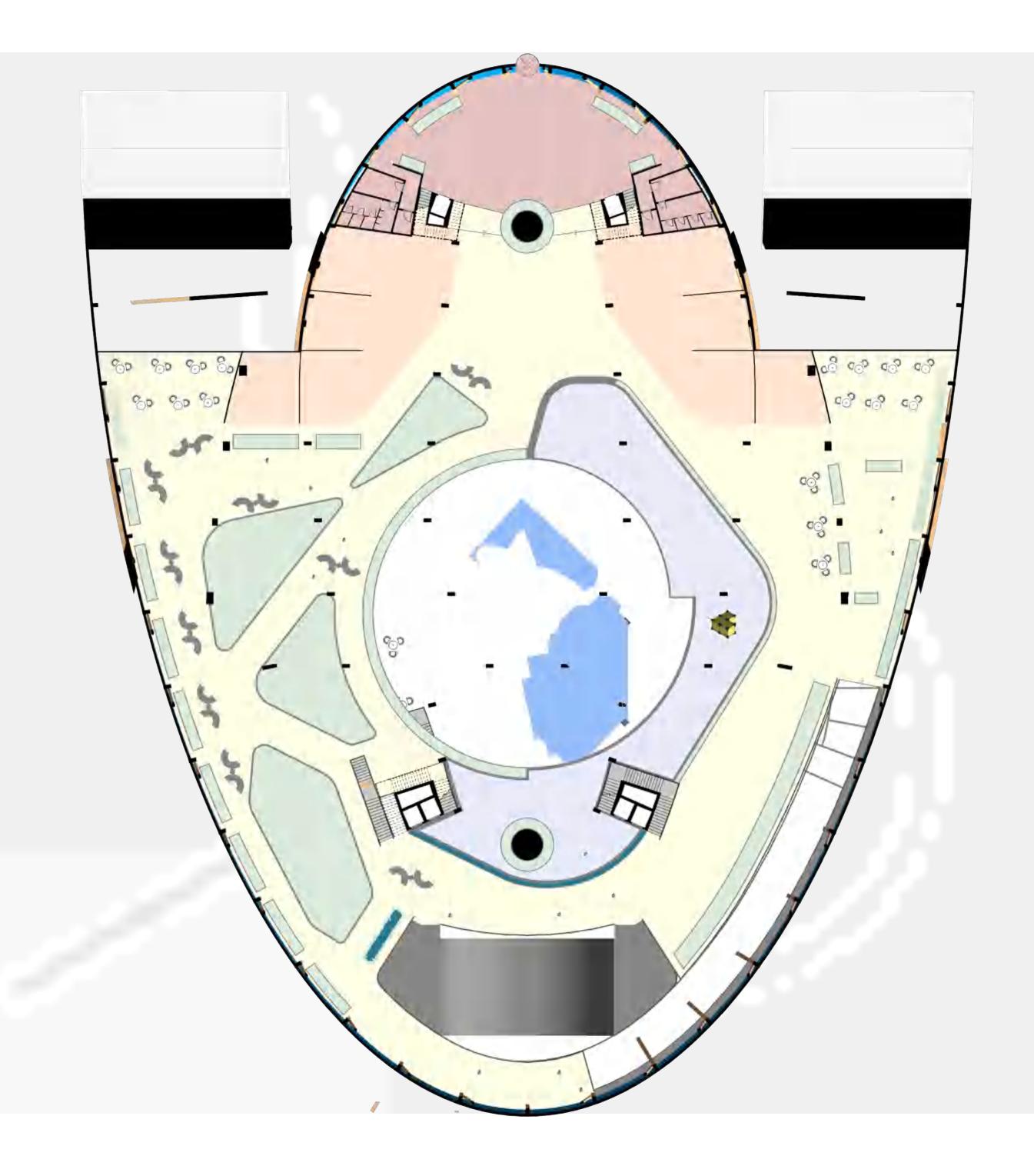
**Basement level 2** 






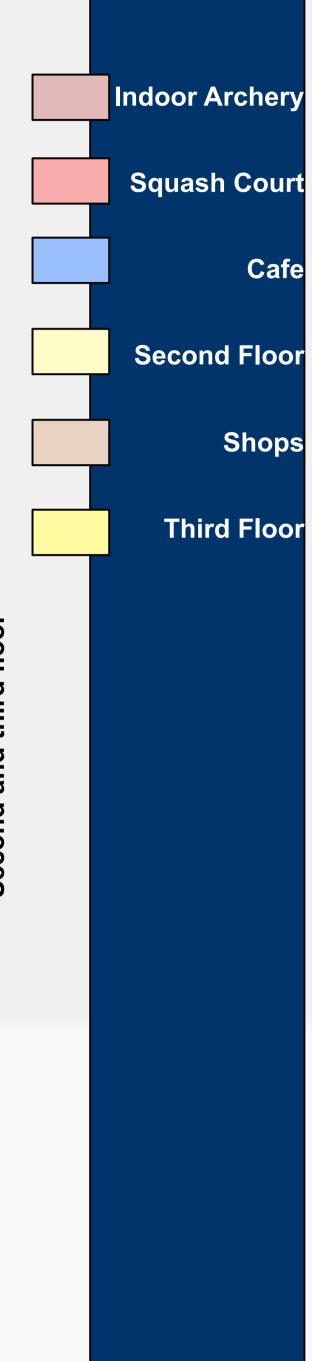


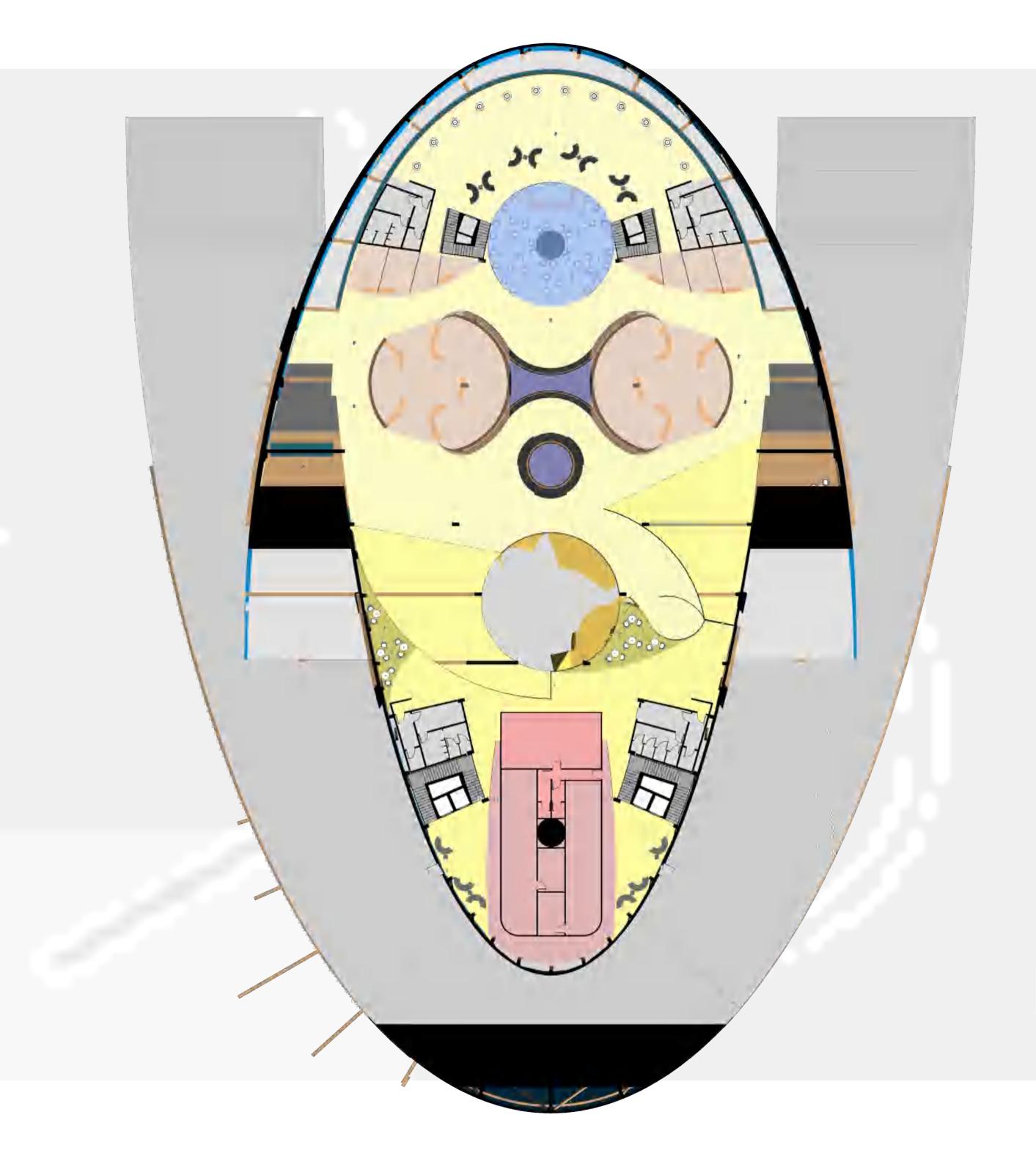
Entrance Kids area **Climbing Wall** Public area Shops Greenery











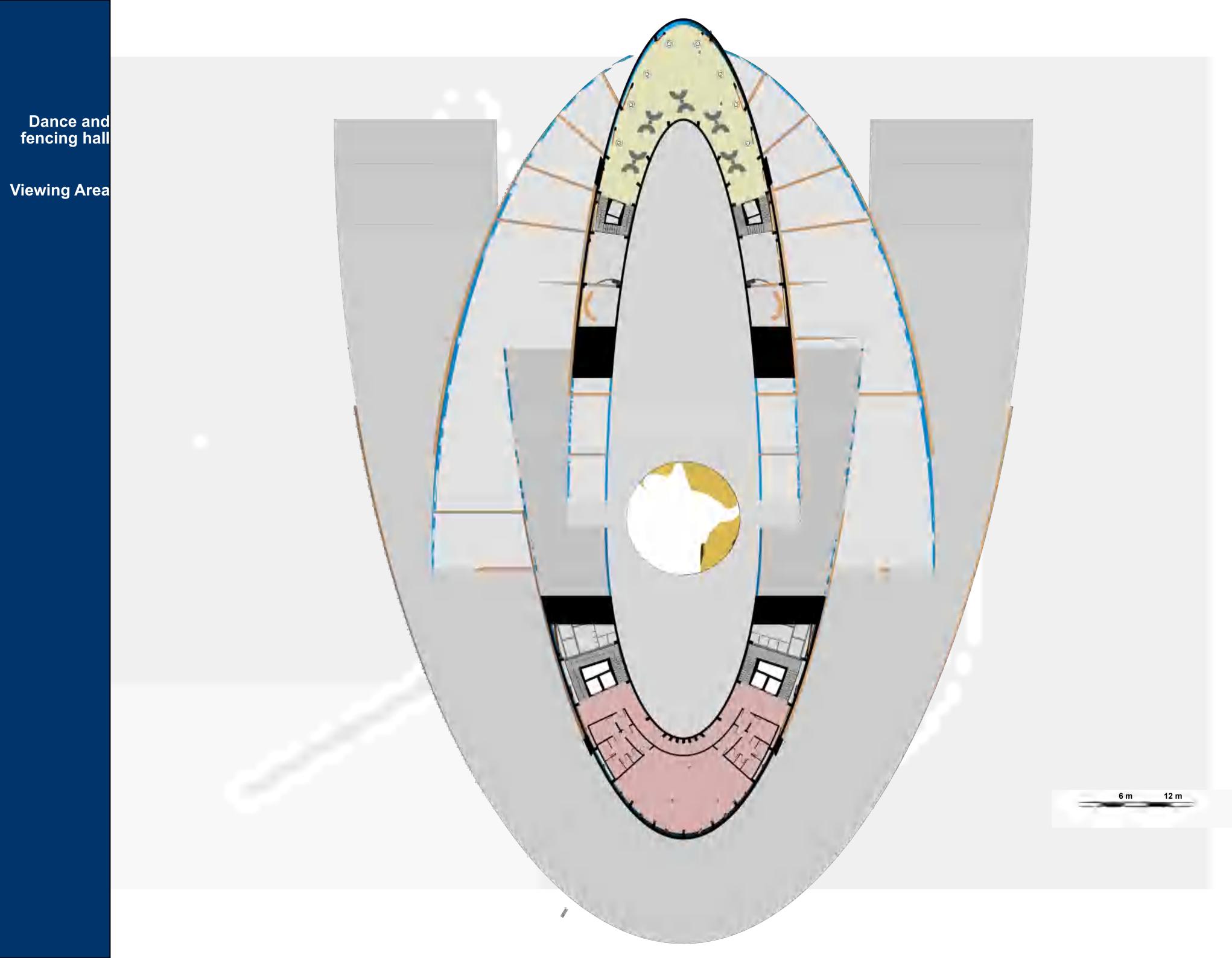



Second and third floor



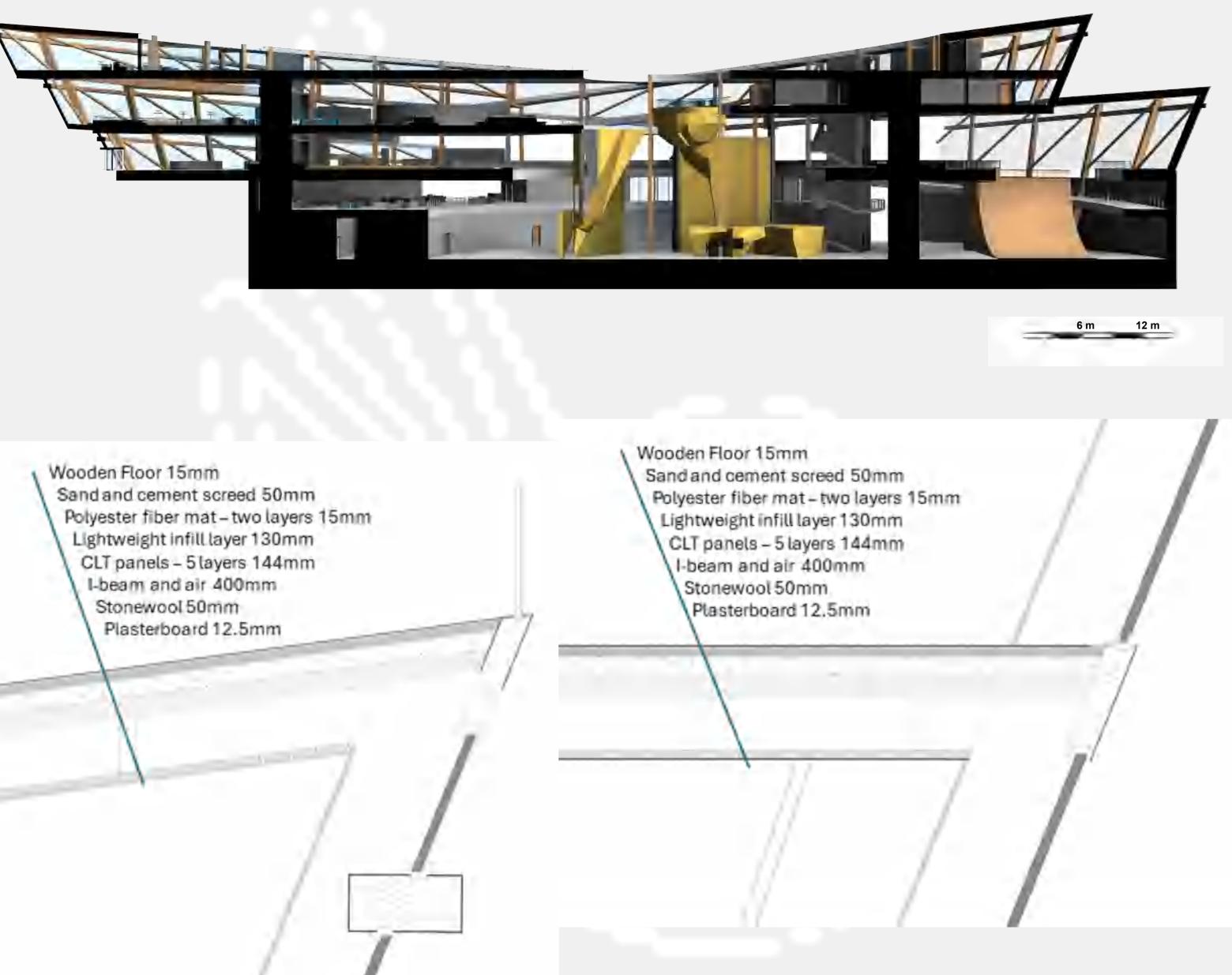







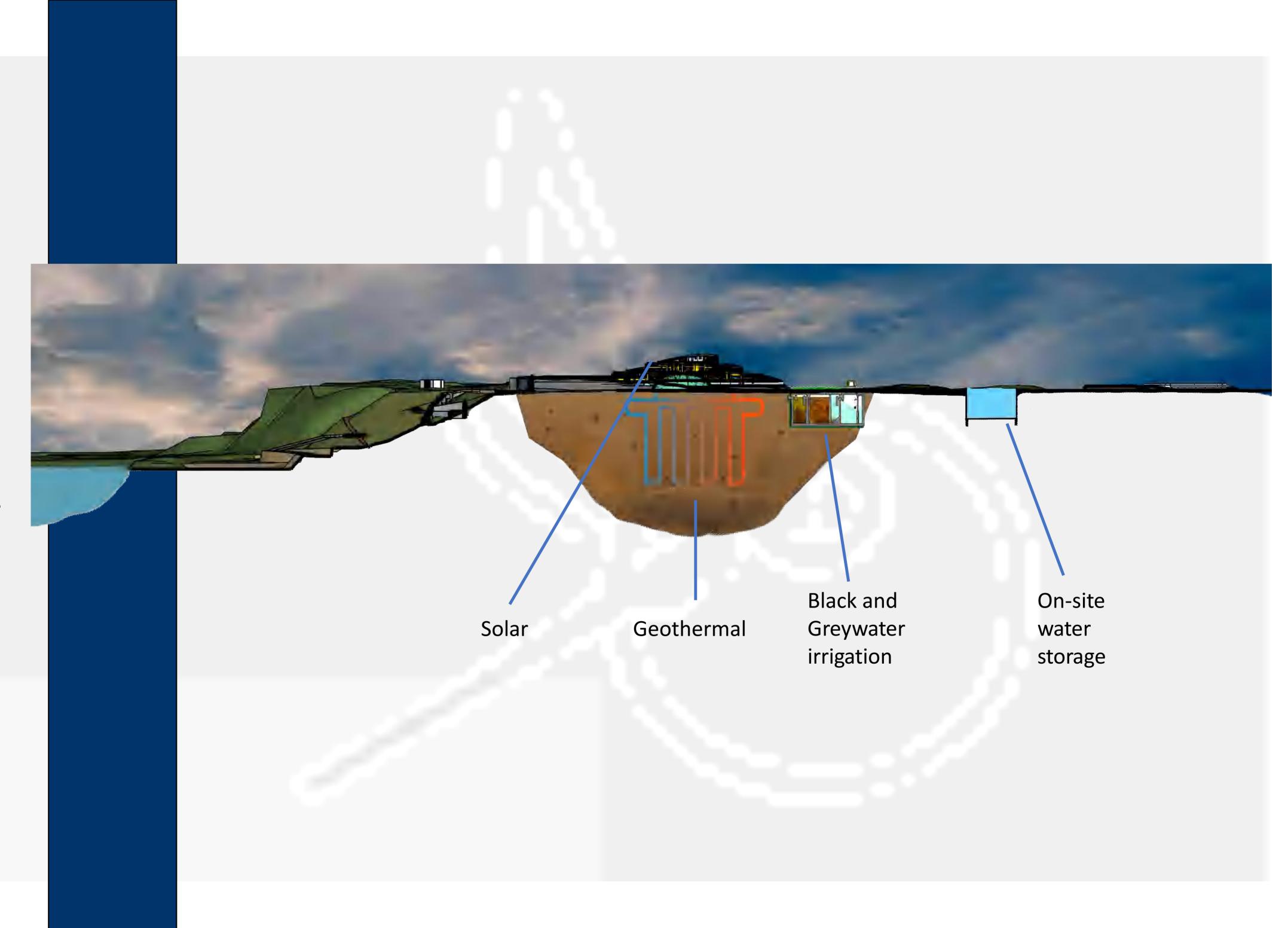













Sustainability

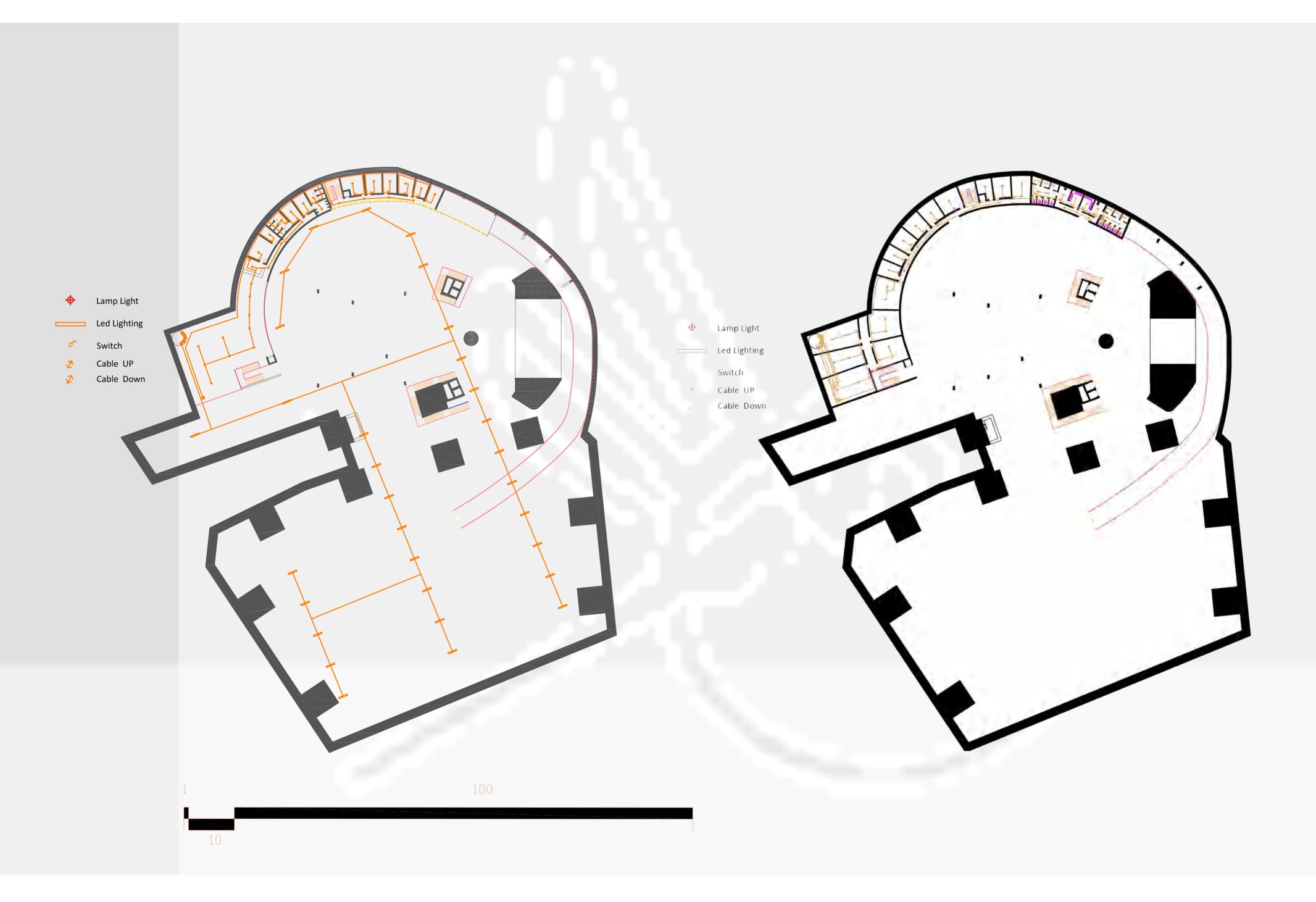


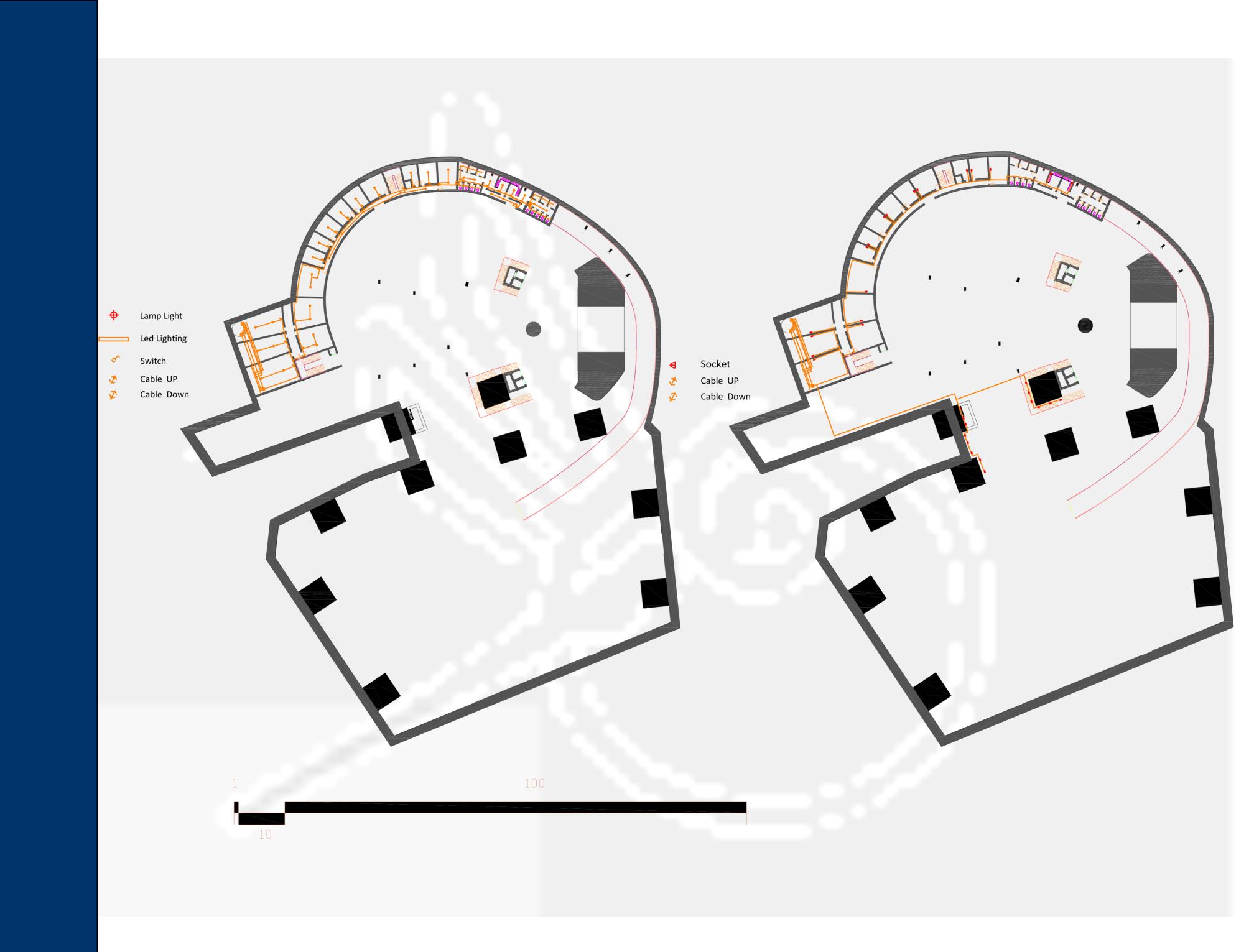


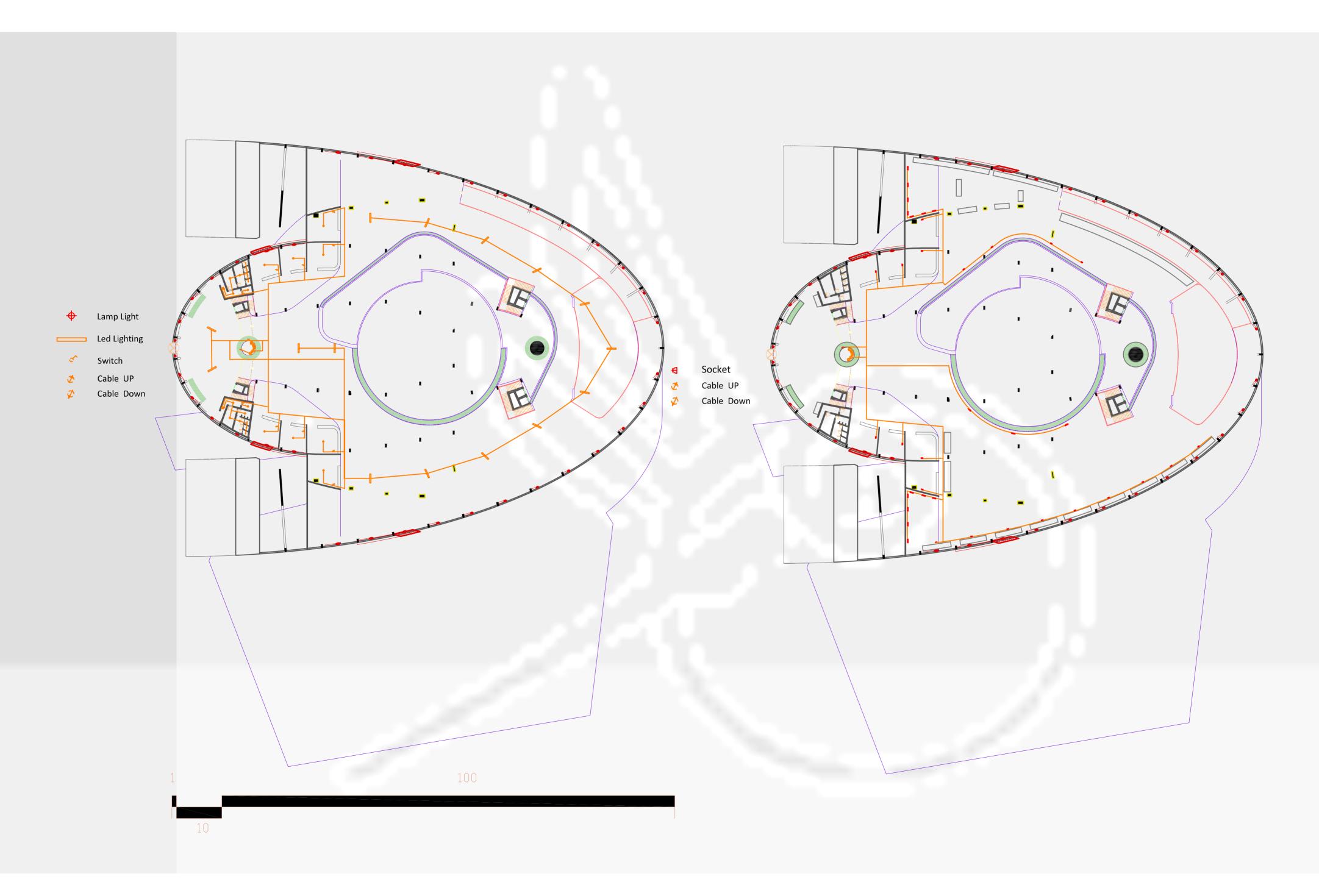
# Renders

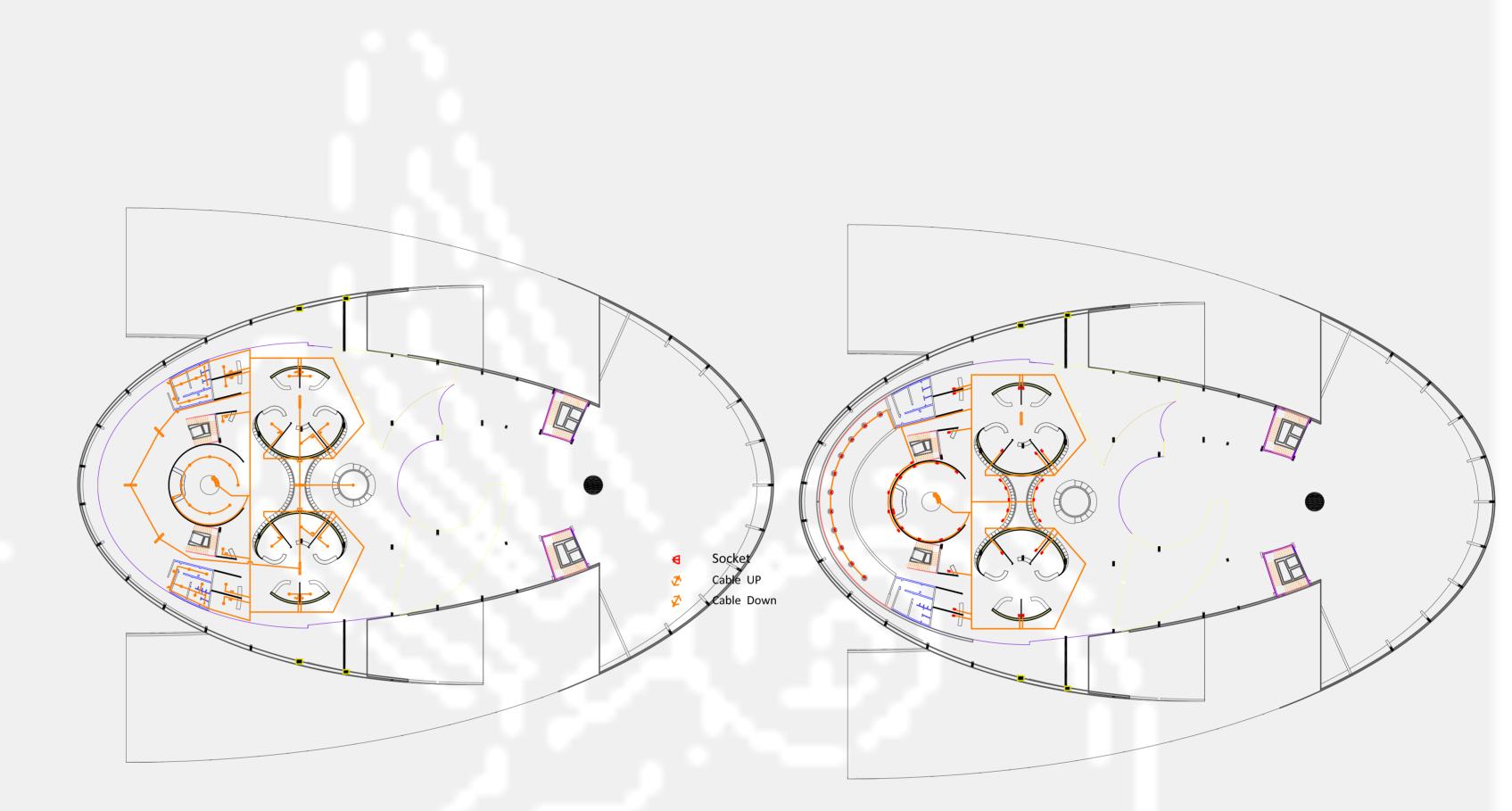








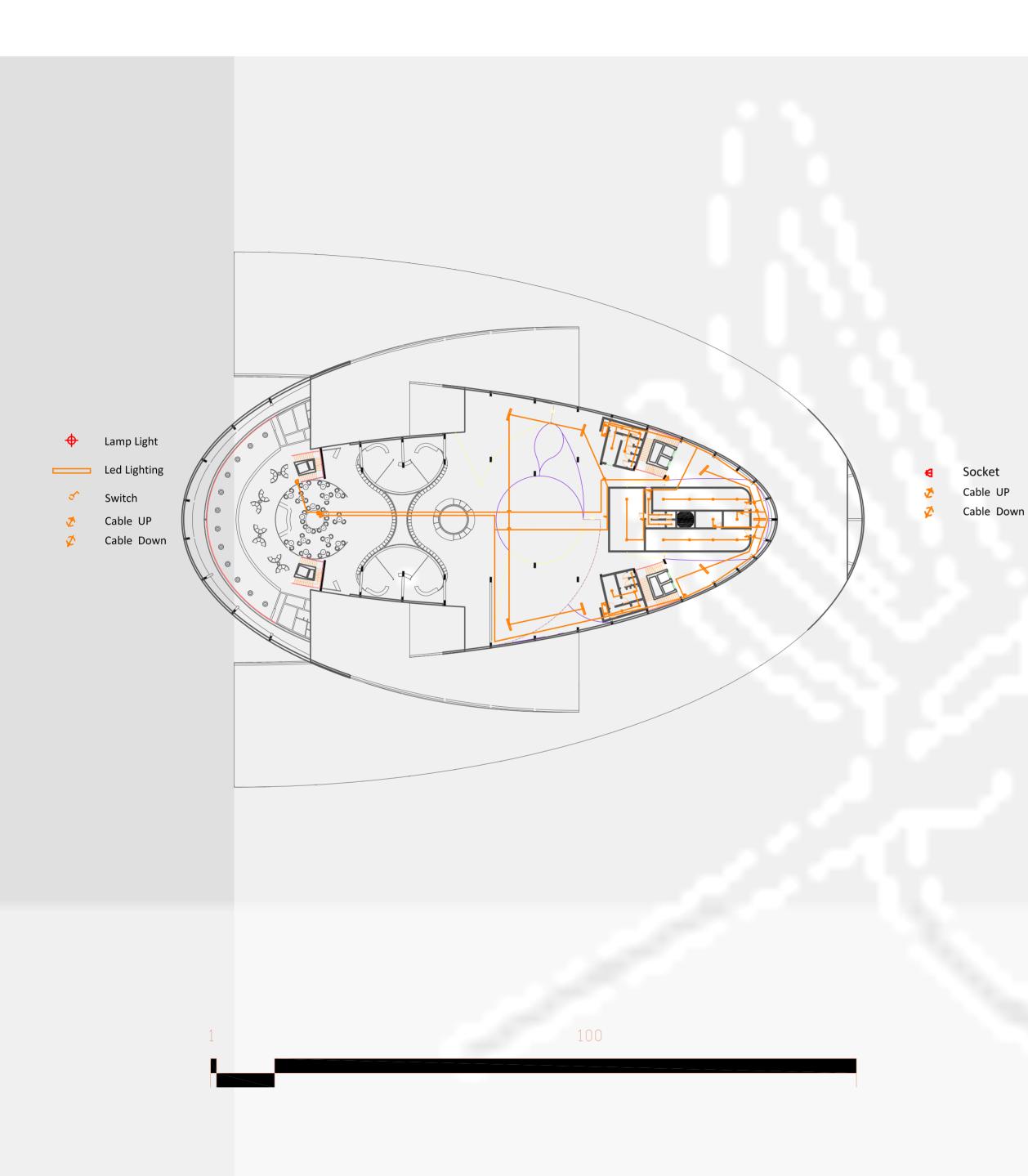


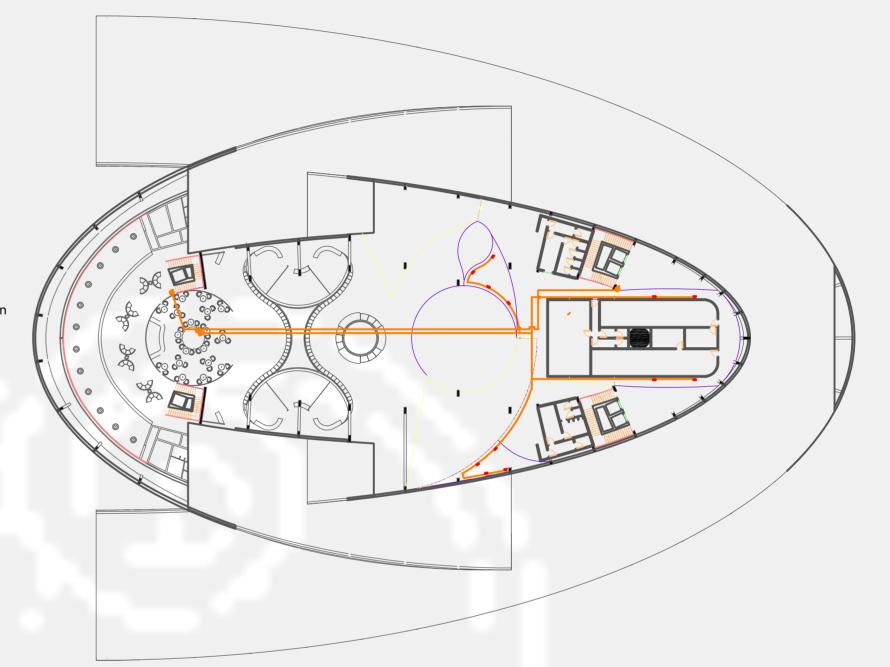


#### Lamp Light

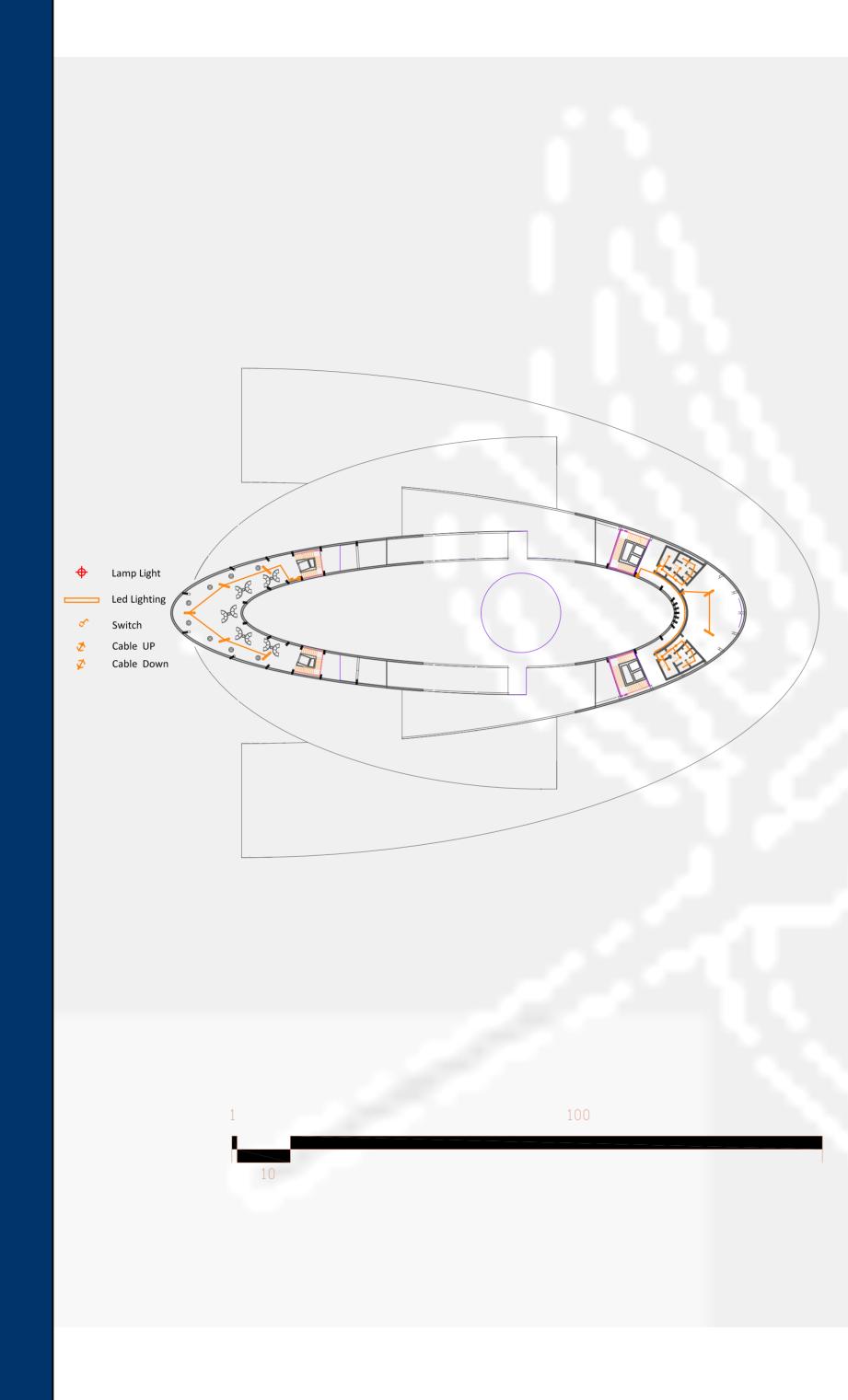
- Led Lighting
- 🕤 Switch
- 🍼 Cable UP
- 💋 🛛 Cable Down

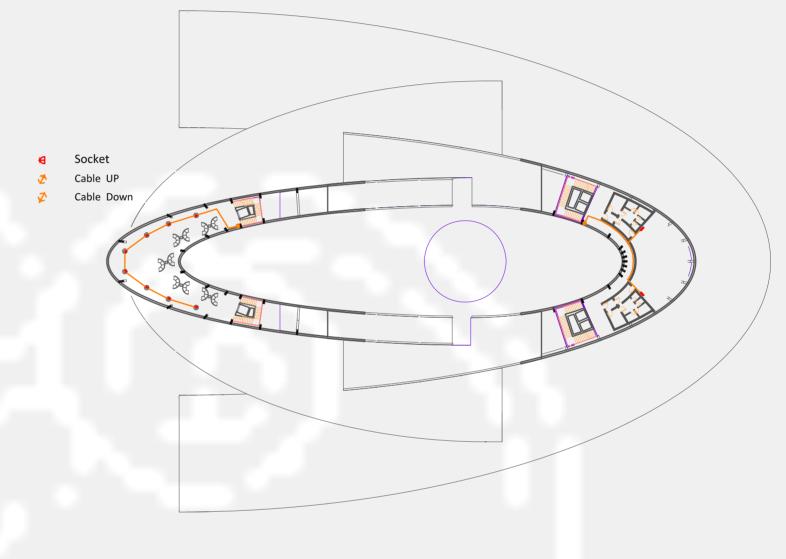


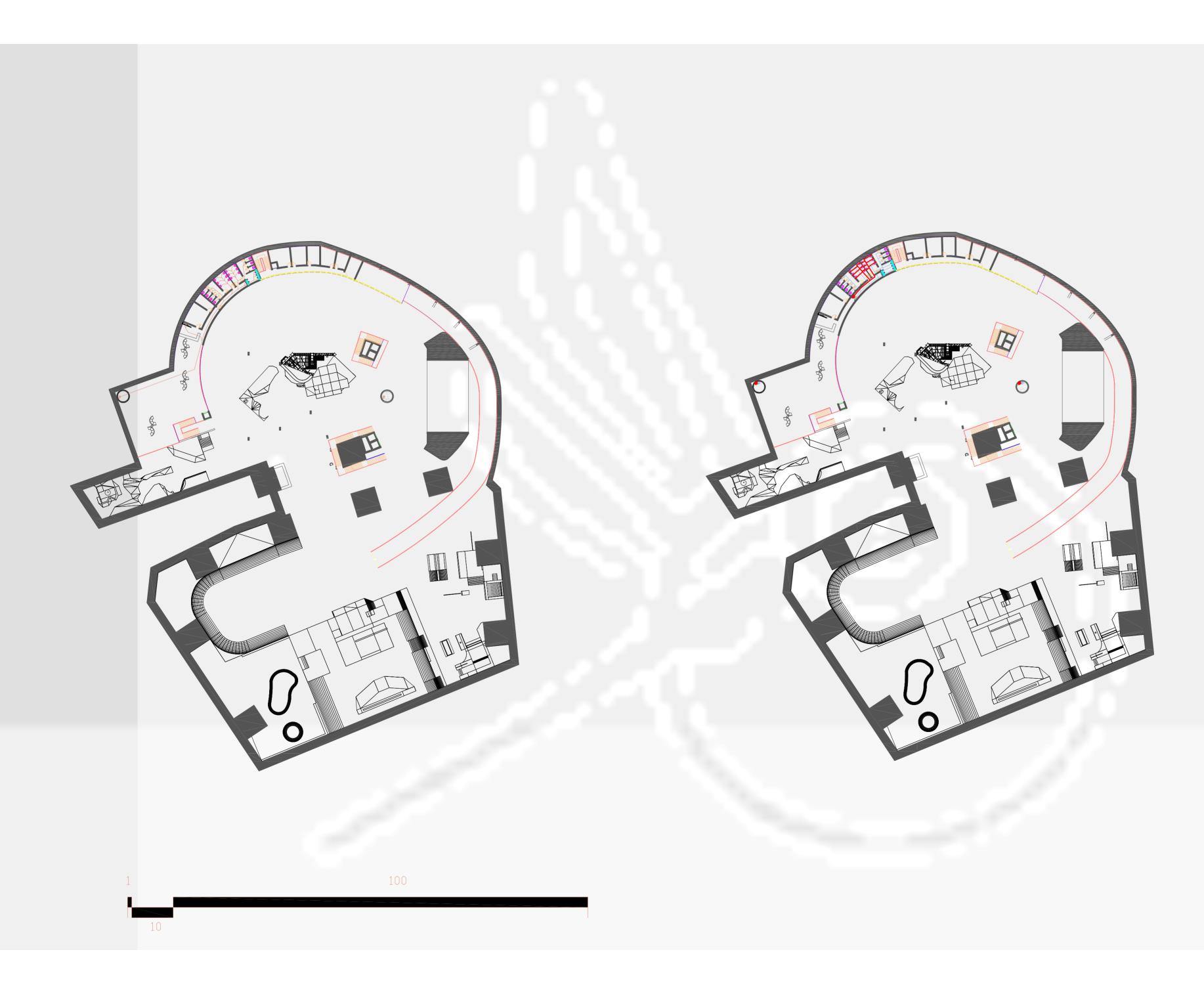


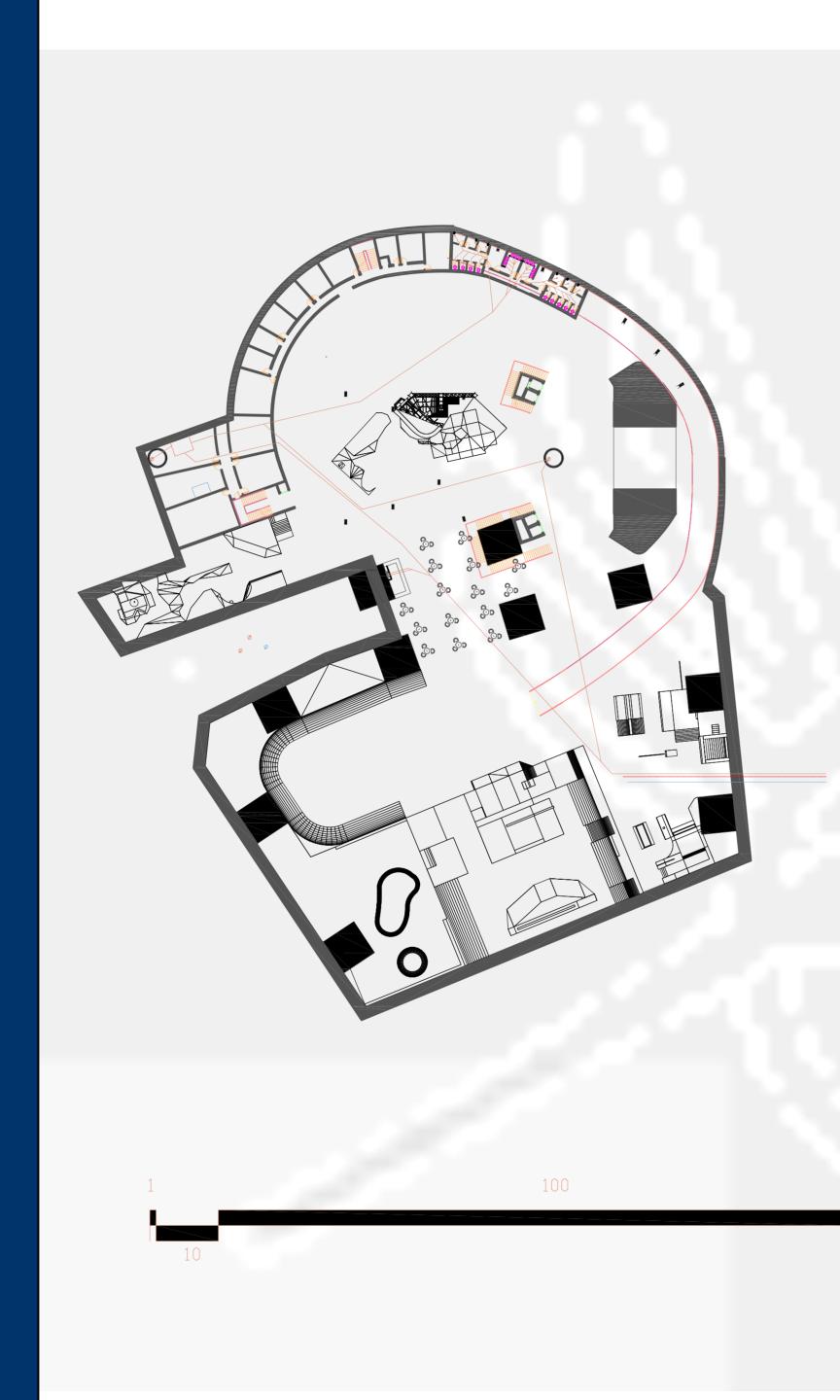


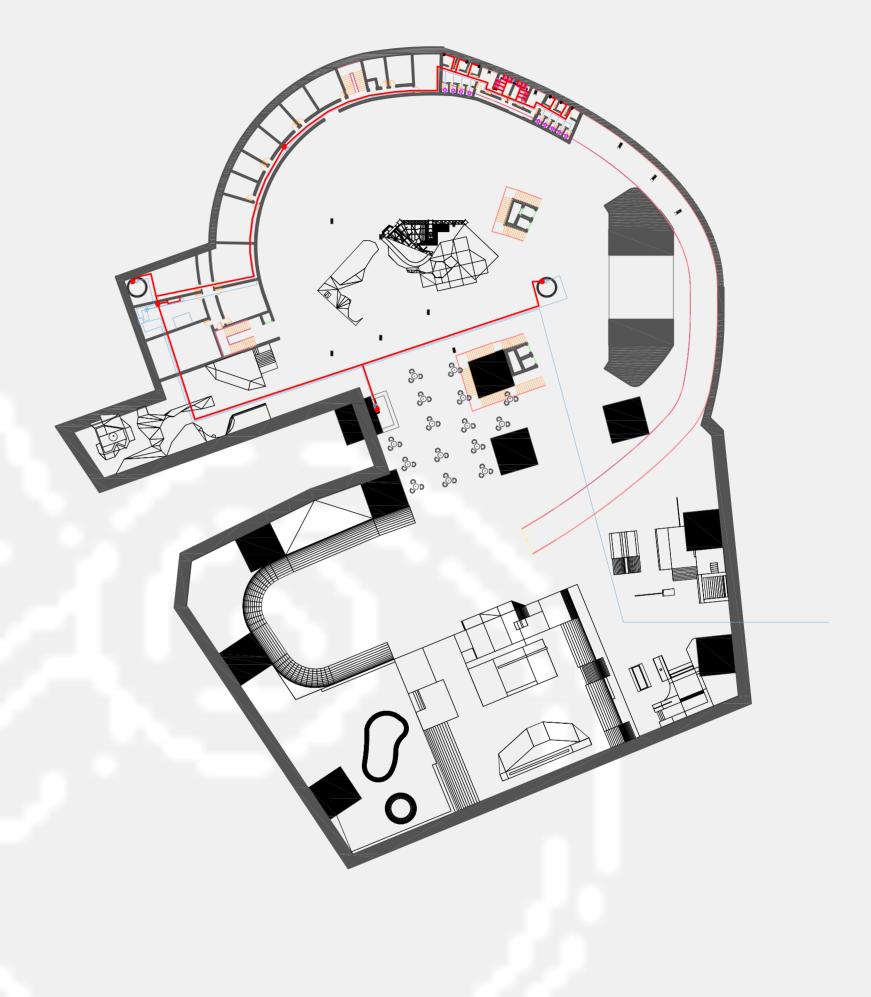
**MEP - Electric** 

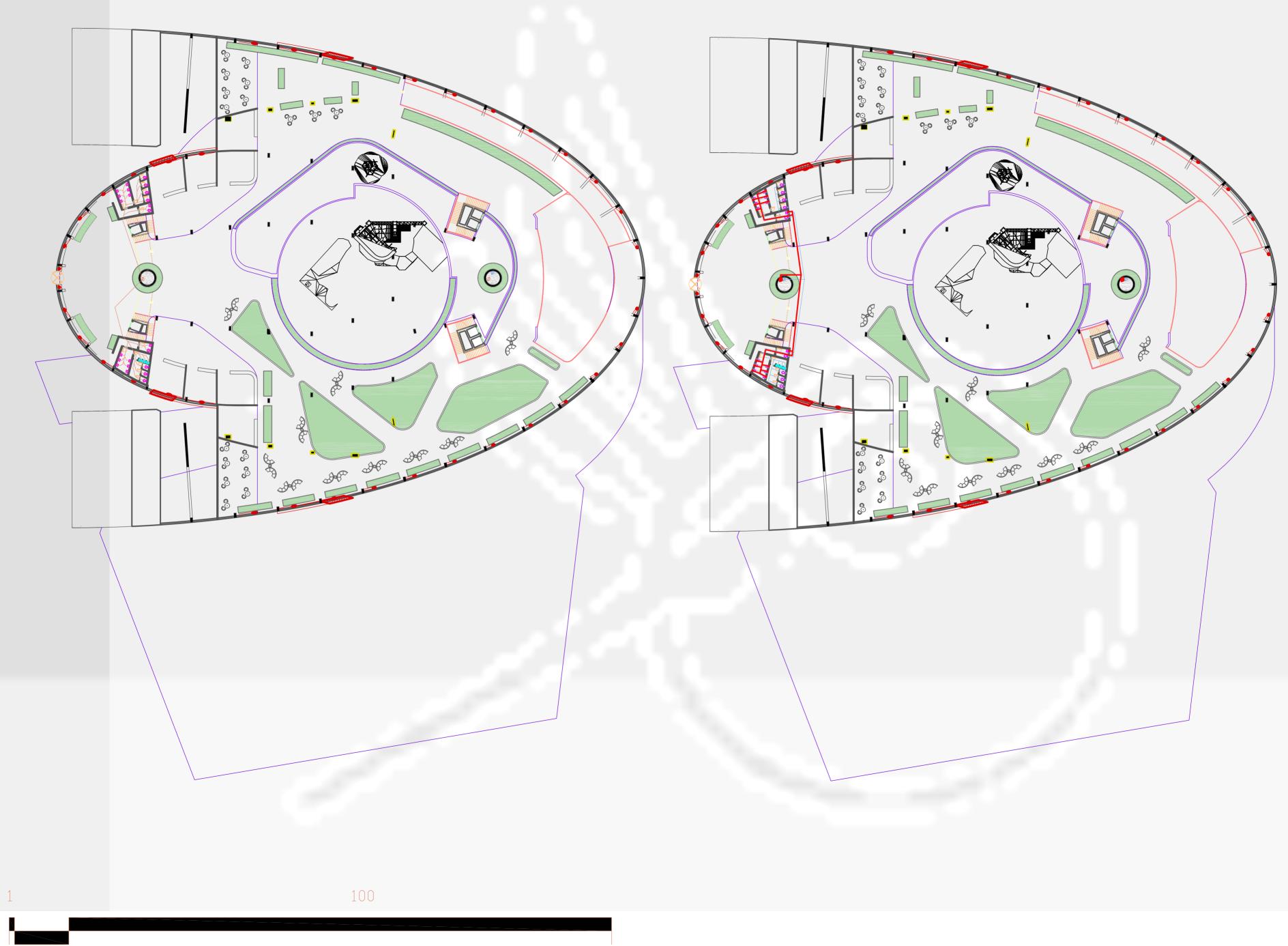




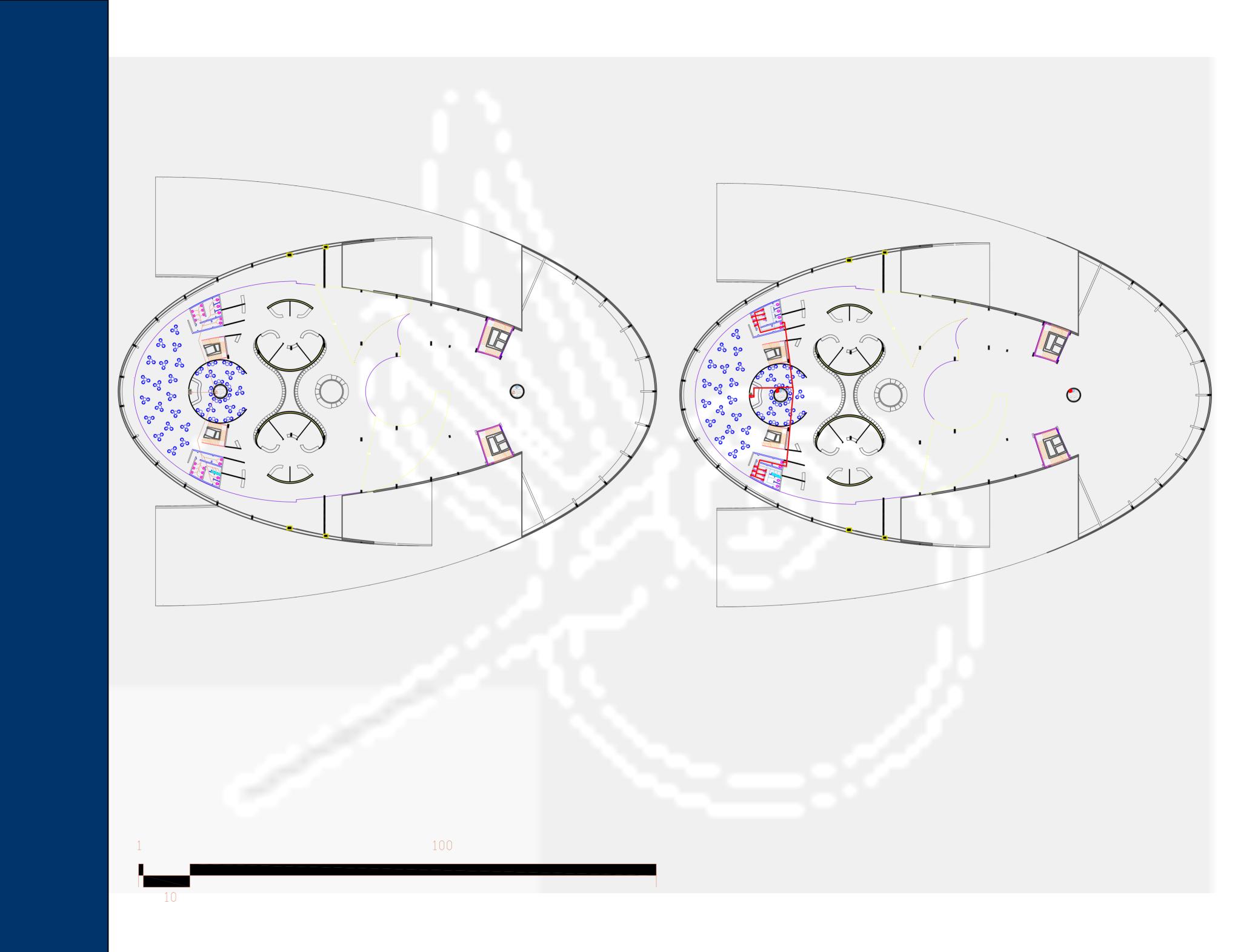


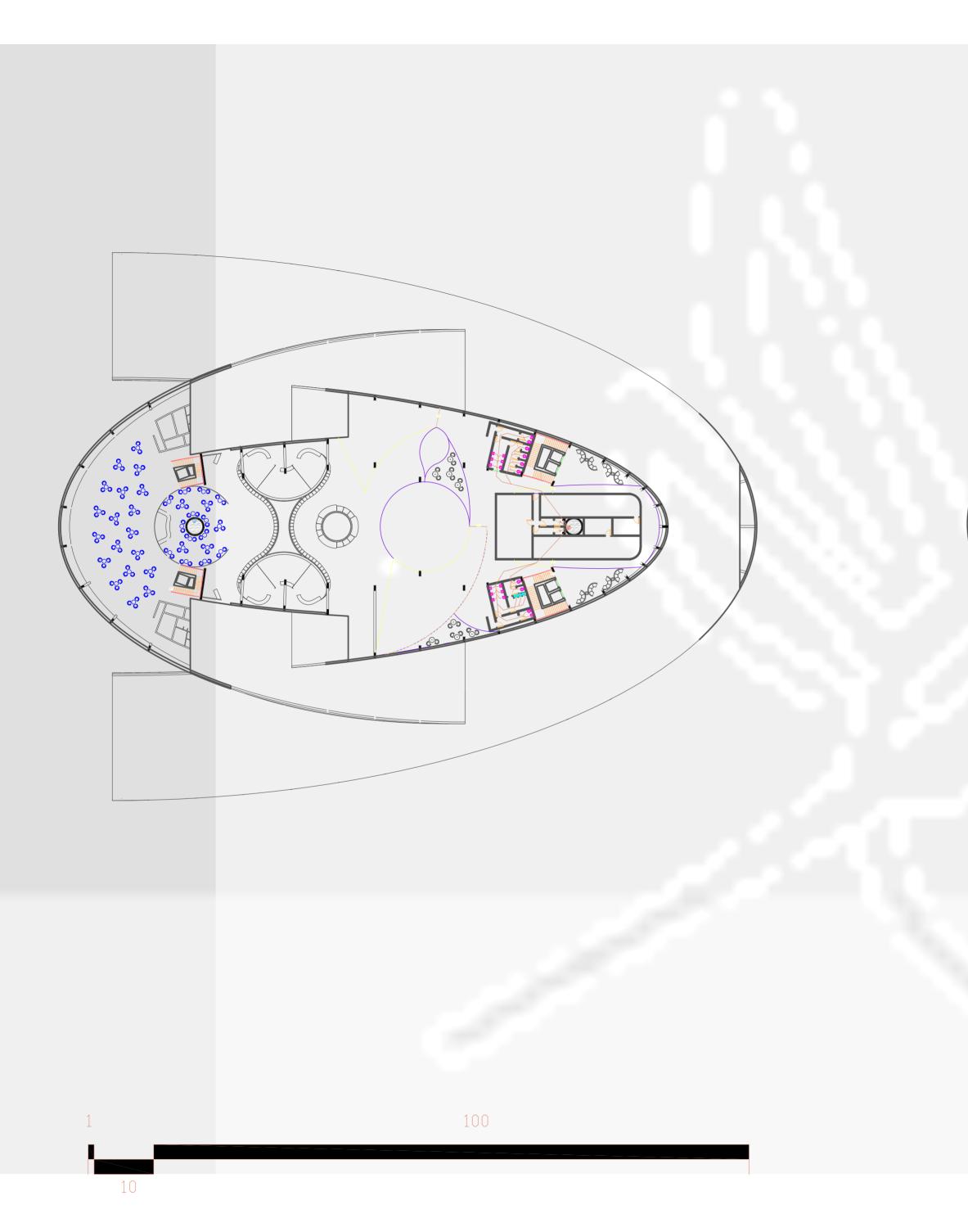


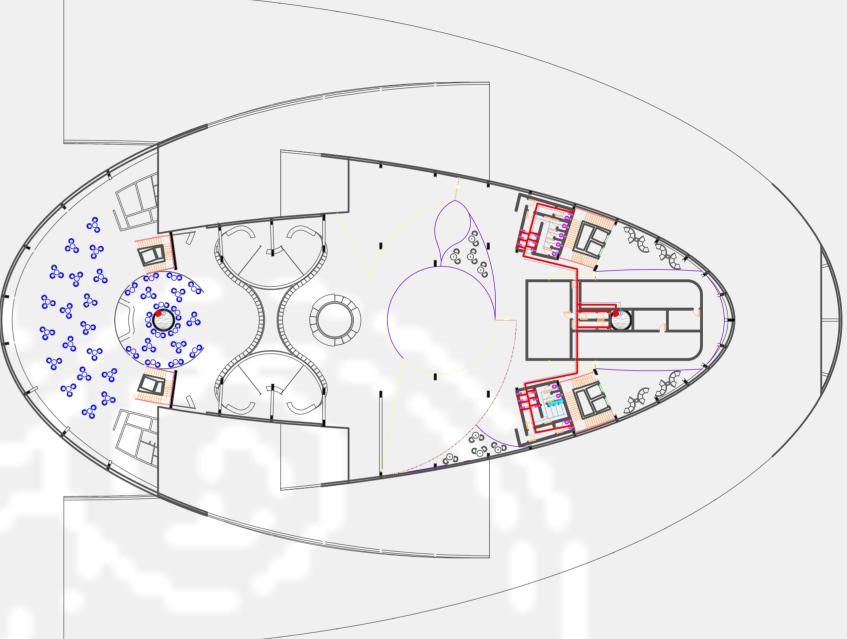


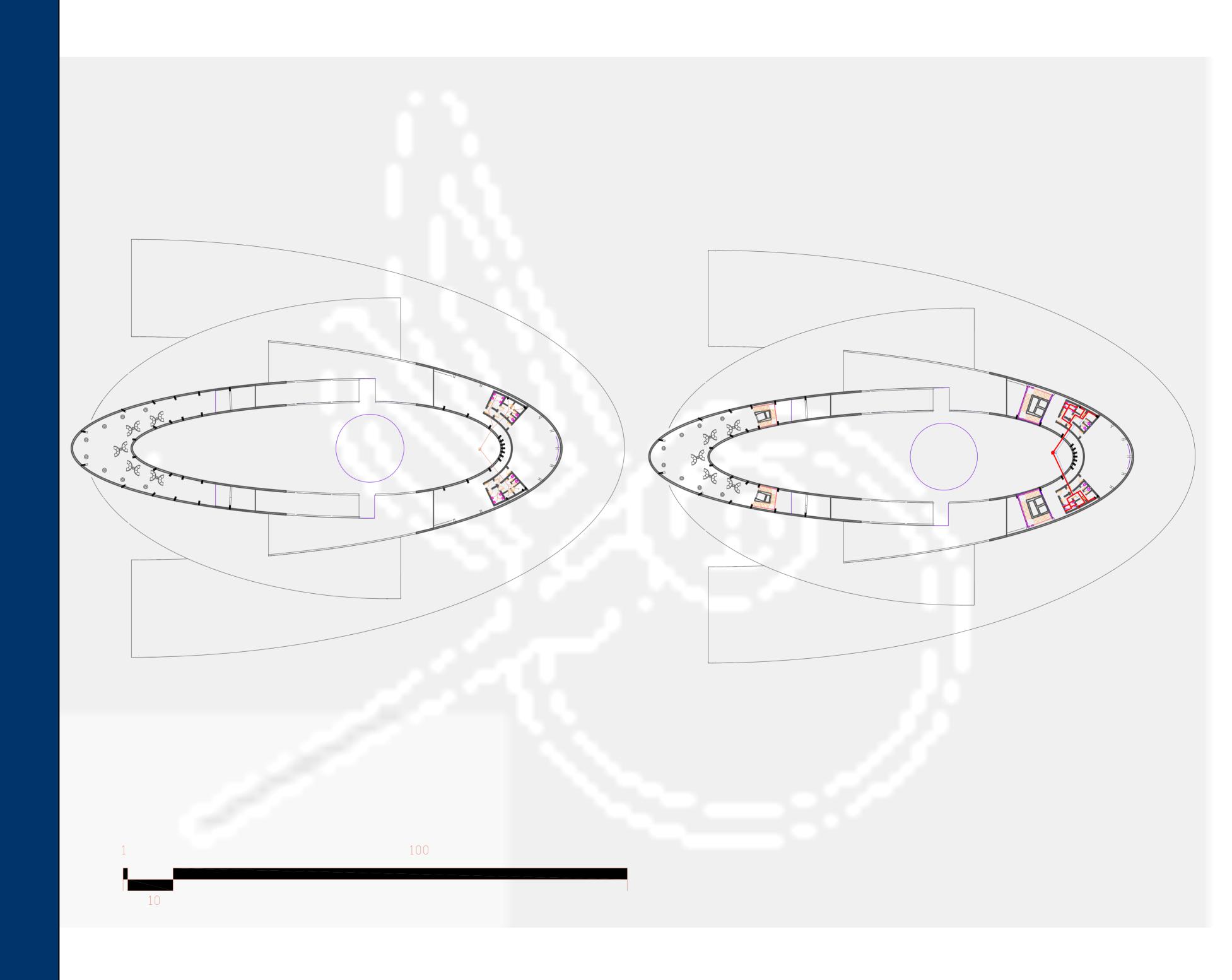


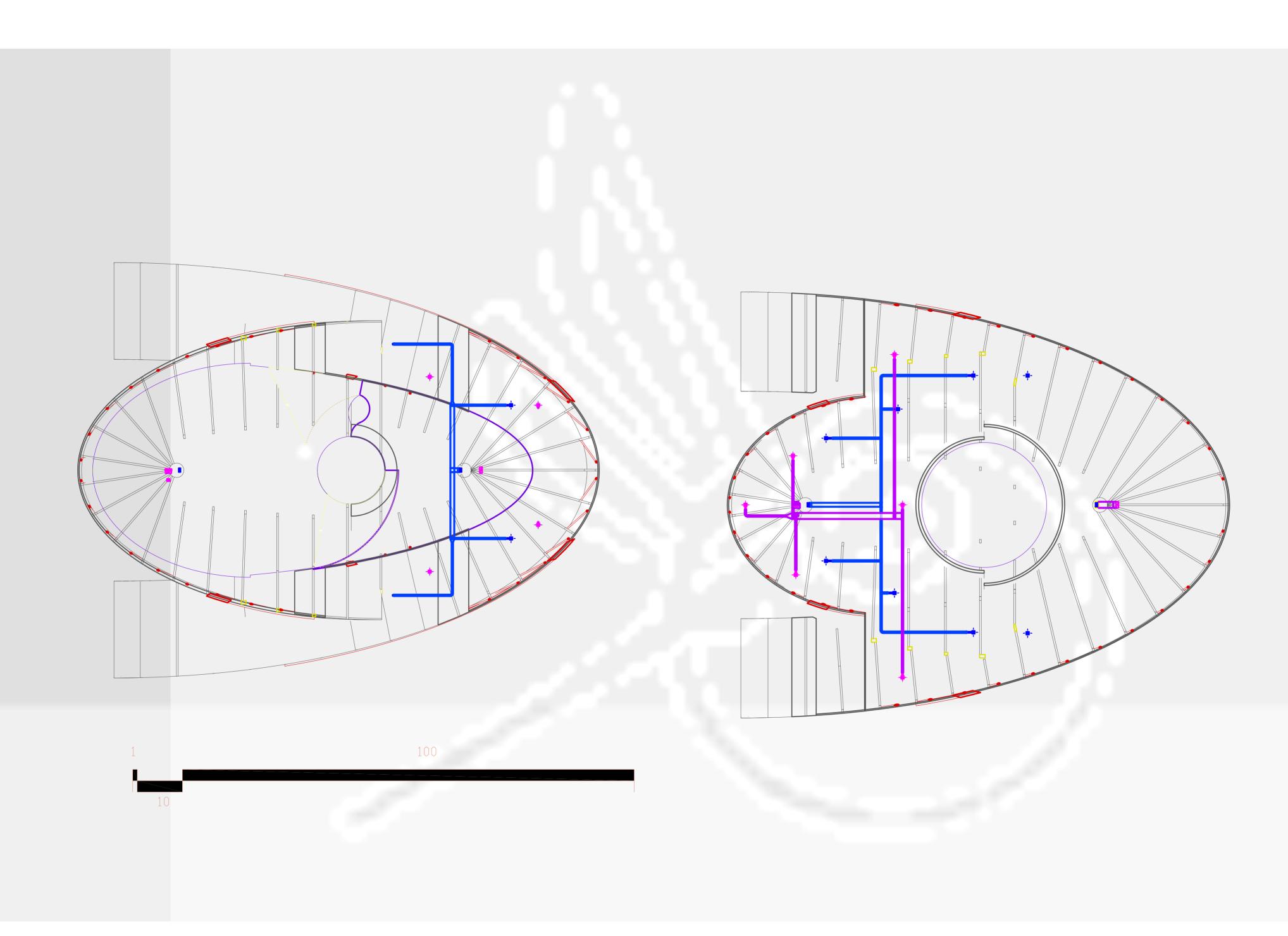




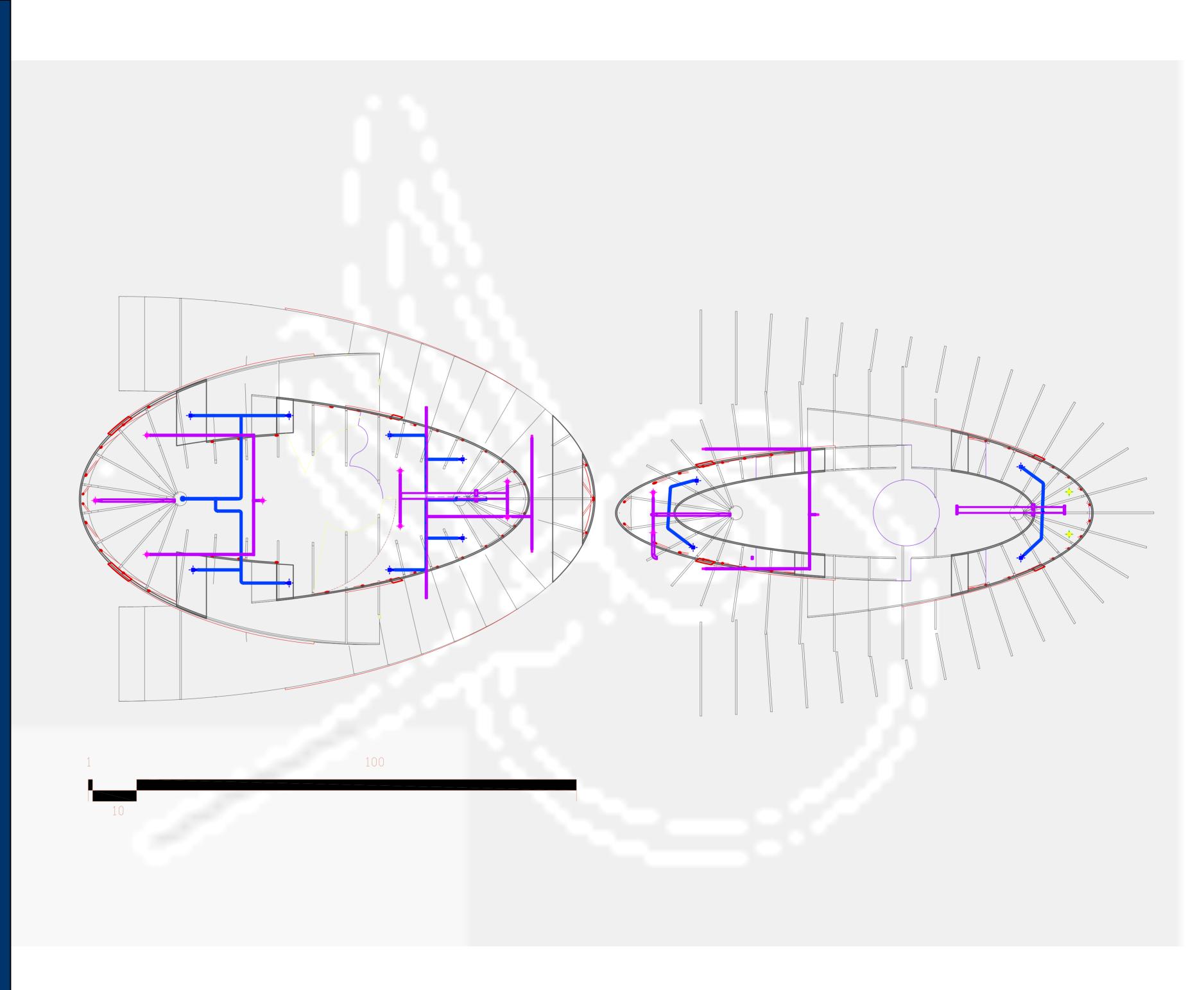


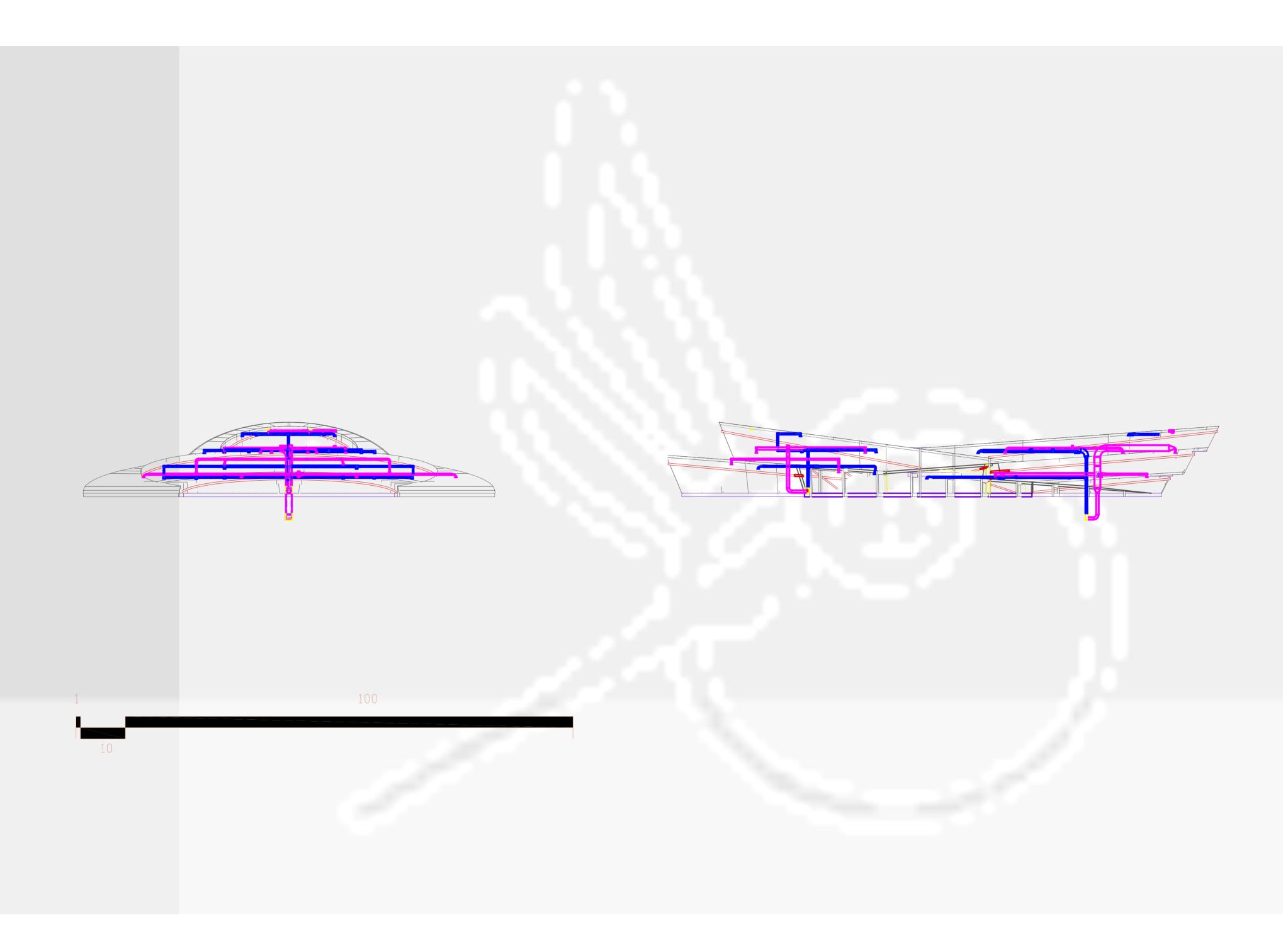






MEP - HVAC





## ABSTRACT

This project is located on Letna plain where the remains of the communist statue reside. The site will include the park area up to the main road where the Sparta stadium and Sparta tram stops are located. The project will be to revitalize the area for all seasons with a facility located centrally to encourage more use of the park yearround. The goal of the project is to blend the two main cultures that are on site, what I call "urban" and "leisure." The facility will be near the art installation of the metronome but will not interfere while allowing access to the site's original title of Belveder or scenic view. This will be done by keeping the number of floors for the building low while setting the facility back to lessen its impact on the city skyline from the perspective of the pedestrian. The site had a bomb shelter created and will also utilize this space to bring a new life to an abandoned area.

TABLE OF CONTEN	NTS			8. MEP
				8.1. Mec
1. BRIEF		(page 5)		8.1.1
2. INTRODUCTION		(p	age 5)	8.1.2
3. PURPOSE OF T	HE BUILDING		(page 5)	8.1.3
4. PROJECT IDEN	<b>FIFICATION DATA</b>		(page 6)	8.1.4
5. BASIC PROJECT	T DATA	(p	age 6-7)	8.2. Elect
5.1 Public Square				8.2.1
5.2 Garden				8.2.2
5.3 Walking Bridg	jes			8.2.3
5.4 Facility				8.3. Plum
6. RESULTS OF CC	NDUCTED SURVE	YS	(page 8)	8.3.1
6.1 History				8.3.2
6.2 Geological sur	rvey and informat	ion on local geolog	ical conditions	8.3.3
6.3 Site utilities				8.3.4
6.4 Existing site b	uildings and gree	า		8.3.5
6.5 Surrounding c	levelopment			9. SUSTA
<b>7. STRUCTURES</b>	STRUCTURES (pages 9 – 11)		s 9 – 11)	10. CON
7.1 Existing				<b>11. REFE</b>
7.2 New				16)
7.2.1 Excavati	ons 7	2.8. Extensions, ad	ditions, roofs	
7.2.2. Founda	tion 7	2.9. Envelope and	drainage	
7.2.3. Waterp	roofing and DPC	7.2.10. Tł	nermal and acoustic	
insulation				
7.2.4. Existing	Bearing structure	es 7.2.11 Floors		
7.2.5. Bearing	structures	7.2.12. Lifts/Stair	rcases	
7.2.6. Horizon	ntal bearing struct	ures 7.2.13. F	ire protection	
7.2.7. Glazed	façade elements			

- hanical
- .. Geothermal
- . Photovoltaic
- . Roof vent
- . Shade "Wings"
- trical
- L. High Voltage
- 2. Low Voltage
- B. Photovoltaic Storage
- nbing
- . Hot Water
- 2. Cold Water
- B. Greywater
- . Blackwater
- . Sewage
- AINABILITY

(page 14)

CLUSION

(page 15)

(page

RENCES/BIBLIOGRAPHY/LITERATURE

**Technical Report** 

## 1. BRIEF

New mixed social culture use of the derelict area of the totalitarian monument and improvements to the existing park

## **2. INTRODUCTION**

This project is to focus on the sharing of the space in Let park near the old Stalin statue ruins. The project will aim create a blending of the socio-cultural elements that already the site without removing or pushing away one or the other two main elements are leisure time and alternative sports "skaters"). The project will blend these two differing lifes so that each can enjoy the time at the site with separate are with the center of the building for interaction and viewin will also occur outside the garden area with separate area enjoy nature, art and alternative arts and a blended area for interaction and potential discussions.

## **3. PURPOSE OF THE BUILDING**

A new mixed social culture use building on site of the derelict area of the former totalitarian monument with additions to the existing Letna park.

MAIN GOAL OF THE PROJECT:

• To insert a new multi-sport and leisure facility into the area behind the `Metronome` kinetic sculpture for all year use and with responsive technologies.

• To revitalise and improve existing park and gardens and insert new leisure and sporting activities for different social and age groups

• To allow the all-season use of internal and external facilities and to improve the viewing of city panorama for visitors

g Letna	4. PROJECT IDENTIFICATION DATA							
	Project name:	Architectural Design 6 – Sharing: AKA -						
	Dragonfly							
	Location:	Letna Park, Praha, Czech Republic –						
etna	C	Old Stalin statue site						
n to	Type of building:	Multifunctional sports and leisure						
dy use	C	omplex						
er. The	Site:	GPS: 50.09815610, 14.41741170						
ts (i.e. styles	Southern border:	Nabrezi Edvarda Benese street (tram						
	S	top Cechuv Most)						
reas ing. This	Northern border:	Milady Horakove street (tram stop						
eas to	S	parta and Sparta Stadium)						
or	Western border:	Badeniho street (tram stop						
	H	Iradcanska ul. Badeniho)						
	Eastern border:	The land before the Ministry of						
	li li	nterior building and						
lict area	Gymnazium Nad Stolou							

Developed 0.3 km<sup>2</sup> Built-up volume 200,000 m<sup>3</sup> Parking 15,900 m<sup>2</sup> Already Existing Green Areas 0.3 km<sup>2</sup>

5.	BASIC PROJECT DATA	5.2.
	Subdivision of the project:	This
	The area will be split into 4 sections that will revitalize the space	pror
	incorporating new sustainability measures and creating an all-season park with paths that lead to the structure built on the site.	The was alre
	5.1. Public Square	The stor site
	This space will start from the existing parking area and will extend the full length east to west of the site. The area will end at the already existing rollerblading paths that were installed.	This wall both
	The public square additions are a pond that connects to a water storage unit that will run between the kept large parallel walking paths. This will serve multiple purposes; during the warmer weather, it can be a playing area for people and help cool the area. During the colder winter season, the area can be drained to become an ice-skating rink similar to the one that is usually built temporarily on the site.	5.3. This crea The wall 5.4.
	The west area of the public square will have a large seating area that has	This
	small gardens for each of the four seasons with a tree in the center.	with new the

## 2. Garden

is subdivision will start from the rollerblading paths that will become a omenade and extend the full length of the site east to west.

e southern area of the subdivision will be the large straight path that ready created.

e area between the rollerblading path will be excavated to create water orage with a stream being dug out to connect the lake that is already on e and will continue to the reflecting pool/ice skating space

is part of the site will have an all-season garden with mechanical "art Ils" that will showcase artists work and can be voted on by the locals th for urban and more traditional art.

## 3. Walking Bridges

is section will be a connection from the bottom of the hill to the top to eate a non-barrier accessible path while keeping the existing stairs. ere will be two "carve-outs" created on the hill to keep the paths alkable and more compact on the site.

## 1. Facility

is section will be between the walking bridges and the garden sections th no changes to the children's park or lake that is already on site. A w pond will be created near the entrance with a stream to connect to e lake and the garden paths blending into the structure.

## **6. RESULTS OF CONDUCTED SURVEYS**

## 6.1. History

Letna Plain, where the site is located, has an important and turbulent history. Within its current history the site was the location of a large statue/monument of Stalin that measured 15.5 meters high and 22 meters long with a bomb shelter created below it. It took 3 attempts to demolish it to the remnants of what it is today.

The Velvet Revolution had a gathering of 750,000 people that happened on the site, this was a non-violent transition of power in 1989 ending more than 40 years of communist rule.

Another demonstration that was the largest protest in the Czech Republic since the fall of communism was the Je to na Nas! (It is up to us!) demonstration and was held on Letna Plain and had 250,000 people in attendance demanding the resignation of the Czech prime minister Andrej Babiš and his justice secretary Marie Benešová. The site has also held several large concerts.

6.2. Geological survey and information on local geological conditions The site consists of rhythmic alternation of sandstones, quartzites, intercalated with siltstones and shales with limestone

## 6.3. Site utilities

High voltage, low voltage, water, and sewage is already on site due to the bomb shelter that was built. The structure is located in this area and will require extensions to connect after subsequent inspections are made to the already existing utilities.

## 6.4. Existing site buildings and green

The Metronome is the only approved building on the site, there are two other small unapproved buildings on the site. One located near the children's park where the structure will be built and another between the rollerblading paths where the promenade will be built (north most of garden area and south of public square).

## 6.5. Surrounding development

The surrounding development consists of residential buildings, Sparta Stadium with the tram stop Sparta to the north. Ministry of Interior building and Gymnazium Nad Stolou to the east. Residential building to the west and tram line to the south at the bottom of the hill with Cechuv Most.

7. STRUCTURES	7.2.8. F
7.1 Existing	All roof
There are two existing structures on the site that are both considered illegal. They are	waterp
not located within the site of the new structure and will not affect the build.	the cer
There is also the art piece of the Letna Metronome that is located to the south of the new structure and will also not be affected	In the t climbin
7.2 New	7.2.9. E
7.2.1 Excavations	The en
Excavation will need to be done to extend the northern side of the already existing underground	meets
site. The excavated material will be used in the creation of the hills for the garden/park area.	The dra pedest
7.2.2. Foundation	
The original foundation will be used with an extension into the north side to support the offset part	7.2.10.
of the main structure.	Therma
	Acoust
7.2.3. Waterproofing and DPC	if possi
For the existing foundation new cement waterproofing will be used to ensure durability of systems already in place and for an extra degree of protection.	7.2.11
For the new structure bitumen waterproofing will be used.	Floors
	well.
7.2.4. Existing Bearing structures	
The existing bearing structures consist of stone and mortar construction with the columns	7.2.12.
measuring 6 meters by 6 meters. This area will be kept after inspection for stability, apart from, the	Lift sha
north wall where the excavation will take place and the new foundation is to be applied.	Staircas
	aluminum.
7.2.5. New Bearing structures	
The new bearing structures for the basement area will be reinforced concrete. The floors above	7.2.13.
ground bearing structures will be a "skeleton-system" of glue-laminated columns and beams	Fire pro
supported by a modified Burr truss, which will also be constructed of glue-laminated timber. All	protect
near glue-laminated bearing structures will be oak from a local region.	the wa

## 7.2.6. Horizontal bearing structures

The horizontal bearing structures will be created from glue-laminated timber, oak from a local region.

## 7.2.7. Glazed façade elements

All glazed facade elements will be recycled triple-paned glass with the highest UV rating available at that time to protect the wooden structure.

#### . Roof and additions

pofs will be walkable. The roofs will be comprised of cross-laminated timber, with bitumen erproofing below the cement walking path. There will be a large 8-meter diameter circle within center of the fourth floor for a mechanical glass roof that will open for ventilation.

e basement there will be a bouldering wall, skate park and two climbing walls. One of the bing walls will reach the second floor and the second climbing wall will reach the third floor.

#### . Envelope and drainage

envelope will comprise of a triple-glazed high UV rated curtain wall. Where the curtain wall ts the burr truss and ceilings/floors will be seals.

drainage will follow the curtain walls along the walking path of the roofs and at points of estrian crossing will have grating. The drainage will flow into the pond in front of the entrance.

#### .0. Thermal and acoustic insulation

mal insulation will be provided by triple-pane glazing as well as the wooden support structures. Istic insulation will be located under the cross-laminated floors and will be of local sheep's wool ssible or another sustainable source, perhaps cellulose.

#### 1 Floors

rs will be made of cross-laminated, locally sourced pine. All I-beams will also be from wood as

#### 2. Lifts/Staircases

hafts will be created from cross-laminated timber.

cases will be made of wood with the railings being made of glass and recycled n.

#### 3. Fire protection

protection will be two layers of gypsum board on ceilings and the main bearing structures. Fire ection will also be in the form of sprinklers. Fire escape is located on each floor directly out to walkable roof that gives direct access to the ground.

#### **8. MEP**

#### 8.1. Mechanical

8.1.1. Geothermal

The main component will be located in the basement mechanical room connecting to the HVAC system. Due to the depth of the preexisting basement the piping will already be under the frost layer and can therefore be a coil-system instead.

8.1.2. Photovoltaic

These will be located on the southern side of the building on the bearing structures. The shading wings will also have photovoltaic cells on them as well.

#### 8.1.3. Roof vent

The roof vent will consist of eight movable elements that will hide under a false under the actual roof. 8.1.4. Shade "Wings"

The shading device will be hidden in the walls of the roof and will have movable elements that will lift the entire part so that it may fold out and offer shade as well as store energy with the photovoltaic cells.

#### 8.2. Electrical

8.2.1. High Voltage

This is already on site from the bomb shelter that was previously built and will be used in the design. After inspection, the existing line will be used to supply electricity to the facility.

#### 8.2.2. Low Voltage

This will be provided to the facility through multiple breaker boxes and splits located on every level of the building.

8.2.3. Photovoltaic StorageThis will be located in the mechanical rooms

#### 8.3. Plumbing

#### 8.3.1. Hot Water

This will be created via heat pumps through the geothermal unit. The water will be sourced from the city with the piping that is already on site from the bomb-shelter (after inspection).

#### 8.3.2. Cold Water

The water will be sourced from the city with the piping that is already on site from the bomb-shelter (after inspection). 8.3.3. Greywater

#### 8.3.4. Blackwater

Filtration and irrigation to the landscaping will be in a separate mechanical room for blackwater.

#### 8.3.5. Sewage

The sewage will be minimized as much as possible using the blackwater system. The original sewage piping for the bomb-shelter (after inspection) will be connected to the rest of the new facility.

Filtration and irrigation to the landscaping will be in a separate mechanical room for greywater.

## 9. SUSTAINABILITY

## 9.1. Rainwater storage

The area between the rollerblade paths will be excavated about 15 meters deep to allow water storage on site. A stream will connect the lake on-site through the excavated water storage to the reflecting pool/ice rink.

## 9.2. Greywater

A greywater filtration will be held within the structure. All showers and sinks will drain into the storage to be filtrated then used for watering the landscaping and non-potable water use (i.e. flushing toilets).

## 9.3. Blackwater

Installing onsite treatment systems like bio-digesters or constructed wetlands to treat blackwater. These systems use natural processes to break down organic matter and filter out contaminants, producing water that can be safely reused or discharged. Another possibility is a TEvap system located in the basement level. The TEvap system can use a root filtration system at a depth that will allow the roots of large plants to reach the system. This will allow no effluent to leave the system while nourishing the plants and minimizing sewage.

## 9.4. Geothermal

The heating and ventilation of the building will utilize geothermal to minimize power and electricity consumption. The basement is low enough under the frost layer that the system can be placed in the basement with the coil unit under the floor or with deeper pipes for a larger unit. In some geothermal systems, the heat extracted from the ground loop can be directly used to heat water. This can be achieved by passing the fluid from the ground loop through a heat exchanger connected to a separate water heating system. Geothermal water heating systems can be scaled to meet the hot water demand of large buildings by sizing the ground loop and heat pump units accordingly.

## 9.5. Solar

Panels will be located along the "skeleton" of the building across the entire southern side. These panels will stack and slide out from each other to maximize sun exposure. The heat gain will be minimized by the panels extending to their maximum in full sun and stacking when there is little or no light and will be reactive to the amount of light while being self-powered.

Battery storage for the reserve power produced from the panels will be in the basement.

**Technical Report** 

## **10. CONCLUSIONS**

These suggested additions to the Letna site will assist in merging the two "cultures" of urban and leisure; without removing or redistributing one or the other. In many cases, the unwanted element is removed or pushed out, This will not need to be done with this design. Urban culture is part of our everyday life and can be shown for what it is, art.

The graffiti on site is there because the area is used little during most of the year and has poor lighting. The lighting and use will increase with this design. The underlying thought of graffiti as a negative aspect to a site is possible to change and has; for instance, graffiti as a mural placed on the side of a building. This same idea can be utilized with the art walls in smaller measures which can then be voted on by the public. This will allow locals to have a say regarding what they see and the interaction when they walk by the wall thinking, "hey that's the one I voted for." Another positive aspect is the competition will allow more street artist to showcase their work and has been shown as a way to lessen unwanted graffiti. The secondary moving wall will have another more classic piece of art that can be seen, so the park, just like the seasons, is constantly changing.

The structure was placed further back so it does not disturb the skyline of the city from the pedestrian point of view. The height of the structure will still raise a person in the cafe or on its roof to allow a scenic view from the location, returning the site to its historically labeled function.

This facility allows a sharing of space for both the urban and leisure cultures with areas of separation if so chosen. The cafe and viewing platform are places the leisure culture can enjoy. The bouldering wall and skating area in the basement are for the urban cultures. These two cultures blend throughout the building with the climbing wall extending through the center and viewing spots for the half-pipe with plenty of places for people to watch sports, have their children play, or just rest in the indoor garden.

Last, the proposed additions are to highlight a more sustainable future and at least a step in the next direction. The site has storage for rainwater so that it is not lost to the river which can then be used to help water plants and lessen the hill's erosion. The greywater and blackwater systems will irrigate the plants and lessen waste. The structure itself uses many sustainable elements with a mindset to assist in achieving targets set by the EU. We can at least start by building with wood, even if this is just a concept.

The warmth wood adds to a space is something that cannot be imitated and just like the people who would share this facility each are one of a kind, however their unity is what makes life sublime, this can be a structure built to last, much like our life.

## **11. REFERENCES/BIBLIOGRAPHY/LITERATURE**

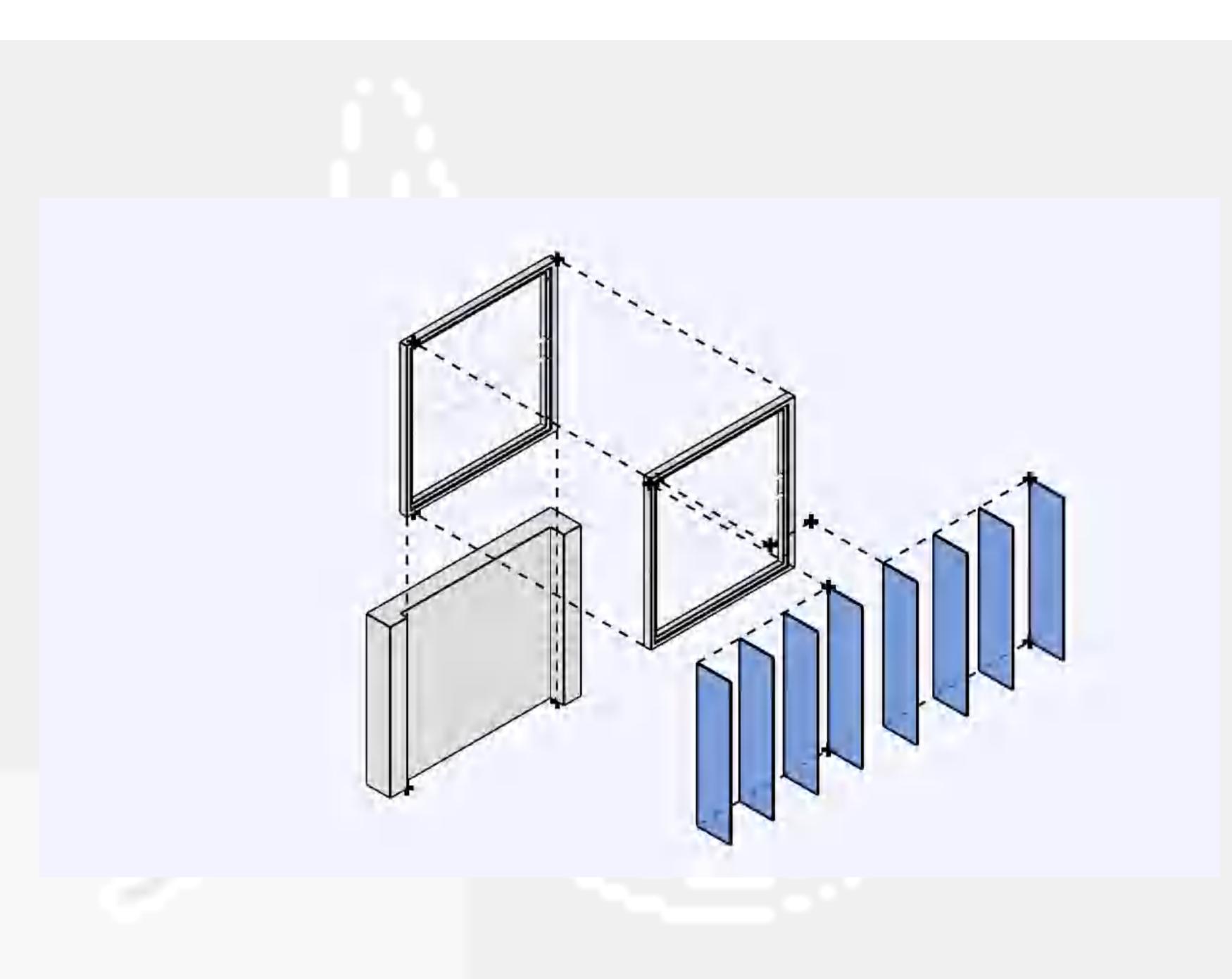
 lokality.geology.cz. (n.d.). Geological localities - Search - Letenský profil. [online] Available at: http://lokality. geology.cz/944&l=e [Accessed 6 April 2024]. Accessed 2024-04-06

2. Krapfl, Jame (2013). Revolution with a Human Face: Politics, Culture, and Community in Czechoslovakia, 1989– 1992. Cornell University Press. ISBN 9780801469428.

3. Kottasová, Ivana. "The 'biggest protest since the fall of Communism' in Prague". CNN. Retrieved 2024-04-09

4. Risks in the design and execution of underground works Archived 2010-03-16 at the Wayback Machine., Stavební magazine 02/2010, Ing. Alexandr Butovič

5. Paulo, P.L., Azevedo, C., Begosso, L., Galbiati, A.F. and Boncz, M.A. (2013). Natural systems treating greywater and blackwater on-site: Integrating treatment, reuse and landscaping. Ecological Engineering, 50, pp.95–100. doi: https://doi.org/10.1016/j.ecoleng.2012.03.022 [Accessed 18 March 2024].



Exploded Axo of shade and solar wings for facility

